

## **MONTANA**

**FWP** Fishing Regulations



**TURN IN POACHERS: CALL 1-800-TIP-MONT** 

## **Welcome Message from Eileen Ryce**

#### Montana's Fish Chief



After another long winter in Montana, it is time to get excited about spring. With spring comes new growth and, of course, a new fishing season.

These regulation booklets get stuffed into tackle boxes, fly vests, glove boxes and backpacks all

around Montana. They not only tell you how to fish legally - they also outline the great fishing opportunities all around the state. From high mountain lakes and reservoirs to large rivers and small streams, there is something for everyone.

This year's regulations have a slightly different layout. I hope you find it easier to use. For the second year in a row, we ran a photo competition for the front cover, and I hope you agree this year's front cover model shows the joy that anyone can experience by getting out and fishing. For the back cover, we ran a competition for the best kids' fish drawing. Briah Ard did a fantastic drawing of a Brook Stickleback. It's great to see youth getting excited about fish.

Keep your eye out for the 2020 Fishing Newsletter. As usual, it will be packed with lots of great information from our staff from around the state. Stop into one of the FWP offices to pick up your copy or visit http://fwp.mt.gov/fish/. I hope you have a great fishing season, and if you get the chance, take a kid fishing!

Eileen Ryce Montana Fish Chief

# HAVE YOU CHECKED OUT

## FISHMT?

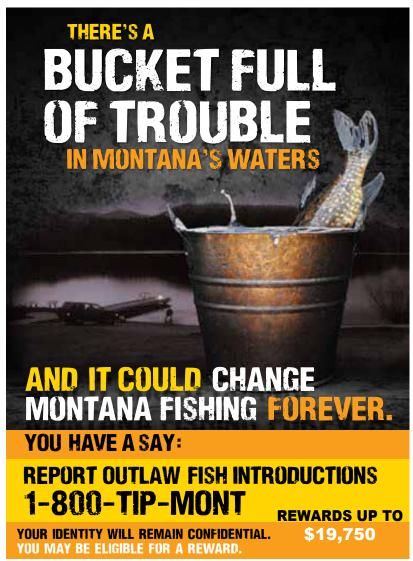
FWP's new site is a **"one-stop shop"** for all things fisheries related.



The new page contains recent fishing news, interactive maps, fishing access sites, waterbodies with photos, species information and so much more!

Regulations • Fish Stocking • Licenses Catch Reporting • Species Information Waterbodies • Fisheries Data

visit today fwp.mt.gov/fish



TIP-MONT rewards plus pledges from Invasive Species Action Network, Walleyes Unlimited of Montana, Montana Catfish Association, Montana Trout Unlimited, Bass Nation, Bass Federation, Montana Pikemasters, & Fishing Outfitters Association of Montana.

MONTANA FISH.

WILDLIFE & PARKS

PROTECTING MONTANA'S WATERS: WE'RE IN THIS TOGETHER.

## Protect the waters you love to fish!

## Stop the transport of Aquatic Invasive Species

#### When transporting watercraft WITHIN Montana:

- All watercraft are required to stop at all open watercraft inspection stations.
- All watercraft crossing the Continental Divide into the Columbia River Basin or into the Flathead River Basin must be inspected before launching.
- Boats with ballasts or bladders, such as wakeboard or wake-surfing boats, crossing the Continental Divide into the Columbia River Basin must obtain a decontamination before launching.
- Due to the detection of invasive mussel larvae in Tiber Reservoir all watercraft exiting Tiber Reservoir are required to be inspected. (MCA 12.5.706) A Certified Boater program is available for boaters primarily using Tiber Reservoir.

#### When transporting watercraft INTO Montana:

- All watercraft entering Montana are required to be inspected before launching, including residents returning to Montana.
- · Boats with ballasts or bladders, such as wakeboard or wake-surfing boats, that intend to launch on Montana waters must obtain a decontamination before launching.
- Non-resident boats (motorized and non-motorized) launching on Montana waters must purchase an AIS vessel prevention pass. To purchase go to fwp.mt.gov and click "License: Buy/Apply."

#### It is illegal to:

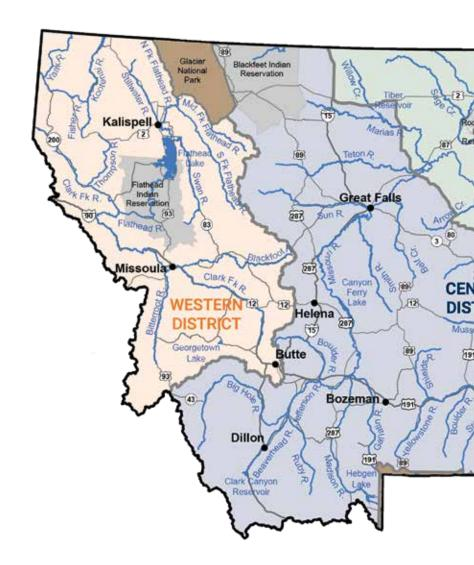
- Transport AIS into or within Montana.Transport live fish and bait fish into Montana.
- Transport surface water.
- · Move live fish, aquatic plants or invertebrates from one waterbody to another without FWP authorization.
- Release unwanted bait fish into water.



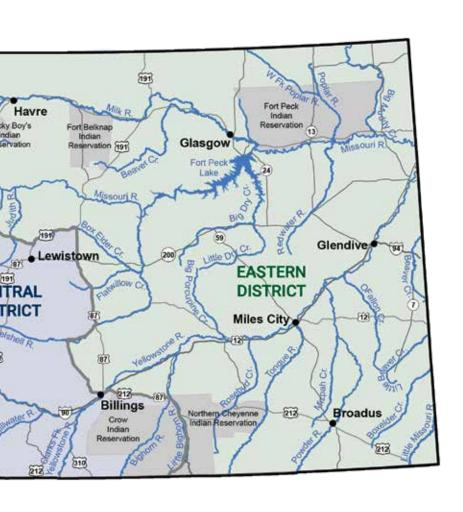
To find a watercraft inspection station

Visit CleanDrainDrvMT.com Call 406-444-2440

## Montana Waterways Map



Visit **FISHMT** for more detaile



d information on each waterbody

#### **Montana Fishing Access Sites**

With over 338 fishing access sites to choose from across the state, anglers enjoy good access to the state's streams and rivers, lakes and reservoirs. You may download a field guide to fishing access sites located on Montana's streams, rivers, and lakes, or you may use the interactive "Visit a Fishing Access Site" at myfwp.mt.gov/fishMT/explore.html to find a fishing access site.



The field guide describes the Fishing Access Sites (FASs) located on Montana's streams, rivers and lakes that vary in size from less than one acre to several hundred acres. Montana's FAS program provides public access to high quality waters for angling, boating, rafting, and other recreation opportunities. In addition, FASs are often popular areas for hunting, wildlife viewing, hiking, bird watching, picnicking, etc. The funding to purchase, develop, and maintain these important sites comes from the sale of sportsman's licenses, state motorboat registration fees, and federal Sport Fish Restoration fees.

#### Fees

There are no day use fees for Montana's FAS program; however, where overnight camping is allowed, a camping fee may be charged. The revenue from the camping fees is used to offset the additional expenses involved in operating and maintaining these higher use sites.

#### **Commercial Use**

A permit is required to conduct commercial activities at fishing access sites. Please contact the Regional FWP administrative office or the FWP website for more information.

#### Camping

Many of the FASs are managed as day use only, but camping is allowed at 97 locations. An overnight camping fee is charged at many of the sites and are available on a first-come, first-served basis.

FASs are primitive or semi-primitive sites. They do not have electricity, running water, or dump stations. Not all sites are designed for access by larger recreational vehicles. It may be necessary to physically inspect the facility before pulling in if the parking area is not visible from the access road.

Additional camping opportunities with higher levels of development are available at Montana's State Parks and at other locations throughout the state. Please refer to the State Parks brochure for a list of state parks with campgrounds.



#### Subject Index

- · · · <b>/</b> ·	
Aquatic Invasive Species	
Bait Fish Species Identification 94-95 Bait Regulations22, 50, 78 Beaver Ponds20, 48, 75 Boat and Motor Restrictions20, 48, 76 Bow and Arrow21, 49, 77	;
C Catch-And-Release Angling	
<b>D</b> Dam Closures	
Eastern Fishing District	
Federal Wildlife Refuges	
<b>G</b> General Information for Anglers 14 <b>H</b>	
Handling and Transport of Legally Taken Fish 23, 52, 80 Hook and Line Limits 21, 49, 76 Hoop Nets	

l ce Fishing 21, 49, 76 lce Fishing Shelter 21, 49, 77 Unlawful Introductions 14 Indian Reservations 89 Irrigation Canals and Ditches. 20, 48, 7	7    }
Licenses and Fees12-13 Live Bait/Leeches22, 51, 78	3
<b>N</b> Nets and Traps22, 50, 77	7
Off-Highway Vehicles90	)
P	
Paddlefish/Regulations14,81-83 Paddlefish Drawing82 Permits89-90 Private Fish Ponds90	<u>)</u>
River Etiquette15	5
S	
Seasons       23,52,80         Setlines       22,49,77         Snagging       22,50,77         Spearing       22,50,78         Sport Fish Restoration       16         Standard Daily and Possession       16         Limits       24,53,84	7
Standard Fishing Regulations	2
<b>T</b> Tagged Fish	5
W	
Western Fishing District19	

Waterway Map Index			
Beaverhead River	57 59 27 29 31	Missouri River Upstream from	88 86 70 45 88

#### **Emergency Fishing Regulations/Closures**

FWP may announce short-term emergency fishing closures in response to biological or environmental conditions. Sport fishing regulations in this booklet for the designated waters will be suspended, and fishing may be curtailed or disallowed for the duration of the emergency period announced by the department. In recent years, many Montana streams have experienced drought conditions. Low stream flows can force trout to congregate in pools, making them more susceptible to anglers. Warm water temperatures can cause considerable stress to trout and can be fatal to fish handled by anglers. Check the FWP website, your local newspaper or call your regional FWP office to find out about emergency regulations/closures.

#### Regulations Adopted by the F&W Commission

By order of the Fish & Wildlife Commission (F&W Commission), the seasons, limits, and regulations listed here shall govern the 2020 fishing season (a fishing season runs from March 1 through the following February). These regulations were adopted by the F&W Commission on October 17, 2019, and will be valid March 1, 2020, through the end of February 2021. The F&W Commission may formally adopt changes to these fishing regulations, including emergency regulations/closures or corrections. Any changes to these regulations for the 2020 season will appear on the FWP website <a href="fwp.mt.gov">fwp.mt.gov</a>. Emergency regulations/closures are posted at access sites. Anglers must check the web to make sure they are in compliance with fishing regulations.

#### **How To Use These Regulations**

Follow these easy steps:

 Determine the fishing district that you will be in and read the district's standard regulations. These are the regulations and limits that apply to a majority of waters in the district.

**WESTERN FISHING DISTRICT - page 19** 

CENTRAL FISHING DISTRICT - page 47
EASTERN FISHING DISTRICT - page 74

Check if the specific water you will be fishing is listed in the District Exceptions to Standard Regulations (waters are listed alphabetically). If the water you plan to fish is identified, the exceptions take the place of the standard regulations for those items listed (i.e. season, daily limits, etc.). If not listed, the District Standard Regulations apply.

- 2) If you don't find the water you are looking for listed in the district exceptions, use the standard regulations for the district you are fishing in. If you don't find a species you are looking for in the exceptions for your water, use the standard regulations for the district.
- 3) New or changed 2020 regulations are displayed in bold italics.
  Or: Check the Montana Fish, Wildlife & Parks (FWP) website at: fwp.mt.gov/fish/regulations/

#### FWP Administrative Regions with Fishing Districts in Color



#### **Contact FWP**

#### TELEPHONE DEVICE FOR THE DEAF - 711 or 1-800-253-4091

#### **STATE HEADQUARTERS** MT Fish, Wildlife & Parks

1420 Fast 6th Avenue PO Box 200701 Helena, MT 59620-0701 406-444-2535 FAX: 406-444-4952

#### **REGION 1**

490 North Meridian Rd Kalispell, MT 59901 406-752-5501

#### **REGION 2**

3201 Spurgin Rd Missoula, MT 59804 406-542-5500

#### **REGION 3**

1400 South 19th Bozeman, MT 59718 406-577-7900

#### **HELENA Area Resource** Office (HARO)

930 Custer Ave W Helena, MT 59602 406-495-3260

#### **BUTTE Area Office** Resource (BARO)

1820 Meadowlark Ln Butte. MT 59701 406-494-1953

#### **REGION 4**

4600 Giant Springs Rd Great Falls, MT 59405 406-454-5840

#### LEWISTOWN Area Resource Office (LARO)

333 Airport Rd Lewistown, MT 59457 406-538-4658

#### **REGION 5**

2300 Lake Elmo Dr Billings, MT 59105 406-247-2940

#### **REGION 6**

1 Airport Rd Glasgow, MT 59230 406-228-3700

#### **HAVRE Area Resource** Office (HvARO)

2165 Hwy 2 East Havre, MT 59501 406-265-6177

#### **REGION 7**

352 I-94 Business Loop PO Box 1630 Miles City, MT 59301 406-234-0900

#### What Do I Need to Fish in Montana?

Age	Conser- vation License	AIS Prevention Pass 16 & Older	License Fee	Total Cost
O-11	No license required. Must observe all limits and regulations.			
Resident 12 - 17, 62 and older,	\$4	\$2	\$5 for 2 consecutive calendar days	\$11
or disabled			\$10.50 for season	\$16.50
Resident 18-61	\$8	\$2	\$5 for 2 consecutive calendar days	\$15
			\$21 for season	\$31
Nonresident 12 and older	\$10		\$25 for 2 consecutive calendar days	\$42.50
		\$7.50	\$56 for 10 consecutive calendar days	\$73.50
			\$86 for season	\$103.50

Resident Sportsman and Nonresident Combination licenses include a season fishing license.

A valid fishing license (see license requirements table above) is required for all types of fishing on state waters. To fish in Montana, most anglers need a Conservation License and a Fishing License, and also an AIS Pass, see table above. You must have your fishing license in your possession while fishing. A license on your smart phone is acceptable.

A Conservation License is needed before you can buy any fishing or hunting license that FWP. Conservation License applicants are required to provide the last four digits of their social security number in addition to the information usually requested. A valid driver's license or a valid photo ID is required to purchase a license.

A fishing license allows a person to fish for and possess any fish or aquatic invertebrate authorized by the state's fishing regulations. It is nontransferable and nonrefundable. The license enables one to fish from March 1 through the end of February of the following year.

The AIS Prevention Pass is required for all individuals who fish in Montana. This new program initiated by the 2017 Montana Legislature and signed into law by Gov. Steve Bullock is helping fund the fight against aquatic invasive species in Montana. **Resident Licenses:** To qualify for a resident license, a person must meet the criteria set out in MCA 87-2-102 and 202. To be a legal resident eligible to purchase a resident fishing license, you must have physically been living in Montana for at least 180 consecutive days (six months) immediately before purchasing any resident license; you must file Montana state income tax returns as a resident, if you are required to file; you must have registered your vehicles in Montana; if you are registered to vote, you must be registered in Montana; and you may not possess or apply for any resident hunting, fishing or trapping privileges in another state or country. At the time of purchase, a person must present a valid Montana driver's license, a valid Montana driver's examiner's identification card, or a tribal identification card. If unsure of your residency status, contact a regional FWP office.

#### Special Fishing Licenses

**Paddlefish:** All anglers must purchase a Paddlefish tag to fish for Paddlefish. To purchase a tag, all anglers must have a valid Conservation License, an AIS Prevention Pass and the required Fishing License. Limit of one Paddlefish tag (one fish) per person: Resident - \$6.50 each Nonresident - \$15 each

Paddlefish harvest only tags will be available via lottery draw (\$5 drawing fee) for the Upper Missouri River Paddlefish season (White Tag) only. Anglers need to apply individually or as a party (up to five people) before 5pm March 27, 2020. See page 82 for specifics on the Upper Missouri Paddlefish drawing.

**Bull Trout:** Hungry Horse Reservoir, Lake Koocanusa and part of the South Fork Flathead River are open for a regulated and experimental Bull Trout angling season. When fishing for Bull Trout each angler must have in possession a valid Bull Trout Catch Card for the specific water he/she is fishing. Anglers may select only one of the following areas: A) Lake Koocanusa, or B) Hungry Horse Reservoir and South Fork Flathead River. Swan Lake is open to angling for Bull Trout without a special permit but no harvest is allowed. All other waters are closed to intentional angling for Bull Trout year around.

Catch Cards are free of charge and are available at the FWP Region One office in Kalispell and at the US Forest Service Spotted Bear Ranger Station. Applications for a catch card are available at the FWP Region One office or online at fwp. mt.gov/fish/license/. Completed applications must be presented at the regional headquarters or mailed to FWP Bull Trout Permit. 490 North Meridian, Kalispell MT 59901.

#### Free Fishing Weekend Fathers Day June 20-21, 2020.

By Montana law, each year on Father's Day weekend any person (resident or non-resident) may fish for any fish within this state without obtaining a fishing license as long as they abide by the seasons, restrictions and bag limits listed in these Fishing Regulations. The two exceptions to this are Paddlefish and Bull Trout fishing, both of which require the purchase of a Conservation and Fishing License. Fishing for Paddlefish also requires a Paddlefish tag. A catch card is required to fish for Bull Trout.

Montana Resident With Disability: Montana FWP seeks to ensure that its programs. services and activities are accessible to persons with disabilities. Montana FWP provides many representative recreational opportunities. To learn more or to request modifications or accommodations relative to a disability, contact the FWP office at 406-444-2449.

- Resident Person With a Disability must purchase a Conservation License \$4. an AIS Prevention Pass - \$2 and a Fishing License - \$10.50. To qualify a person must be permanently and substantially disabled. Applications are available on the FWP website however, they can only be certified at a regional FWP or by mail.
- Lifetime Fishing License for the Blind \$10 plus an annual \$2 AIS Prevention Pass. Visit the FWP website for an application.

**Veterans Administration Patients:** Permits are available for patients residing at VA Hospitals and residents of State institutions, except the State penitentiary. These free permits are available on-site at the VA hospital or State institution. Contact 406-444-2452.

Legion of Valor: A Conservation License allows both residents and nonresidents, regardless of age, to fish. Legion of Valor membership card required to qualify. Available only at FWP offices.

Care Facility: The manager or director of an eligible facility licensed in Montana may apply for permission to take supervised residents fishing during activities approved by the facility. Licensed facilities include long-term care, personal care, home for persons with developmental disabilities and home for persons with severe disabilities. Contact 406-444-2452.

Education Exemptions: Free fishing license exemptions are available for qualified educational events and fishing clinics. For information on these free educational exemptions, call 406-444-9943.

Purple Heart: Residents who have been awarded a Purple Heart, regardless of age, may fish and hunt upland game birds with a conservation license issued by the Department.

- Nonresidents who have been awarded a Purple Heart, regardless of age, may fish and hunt upland game birds with a conservation license issued by the Department during expeditions arranged by a nonprofit organization that uses fishing and hunting as part of rehabilitation.
- Verification of Purple Heart and DD 214 Form required to qualify. Residents only available at FWP offices. Nonresidents only available at FWP Headquarters in Helena.

#### Penalties for Violations of the Law

Most fish and game violations are misdemeanors that are punishable by a fine not to exceed \$1,000 and imprisonment for not longer than six months. The court may also order the forfeiture of any current hunting, fishing and trapping licenses and the privilege to hunt, fish and trap, or use state lands for recreational purposes for a period set by the court.

Taking an over limit of fish will result in a fine plus restitution to the state for each fish over the limit. Restitution for Bull Trout may be up to \$500 per fish and for river Arctic Grayling, White Sturgeon, and Paddlefish restitution is \$300 per fish.

#### It is Unlawful and a Misdemeanor

- To violate any regulations listed in this booklet.
- To introduce any fish or viable fish eggs into any waters without FWP permission.
- To refuse to show one's fishing license upon demand.
- To refuse to show one's fish upon demand.
- To loan or transfer your fishing license or tags to any person.
- To sell game fish except as prescribed by F&W Commission regulations.
- To leave or dump any dead animal, fish, garbage or litter in or on any state, federal or private property where public recreation is permitted.
- To stun or kill fish by using any carbide, lime, giant powder, dynamite, or other explosive compounds, or any corrosive or narcotic poison. To possess these substances within 100 feet of any stream where fish are found is unlawful.
- To hire or retain an unlicensed outfitter or guide.
- To waste any part of game fish suitable for food (see Waste of Fish or Game definition on page 93).

#### **Penalties of Unlawful Introductions**

- Fines of \$2,000 up to \$10,000 and imprisonment for up to one year.
- Liability for all costs to eliminate or mitigate the effects of the violation.
- Loss of hunting, fishing and trapping privileges for at least 5 years.

**Montana Stream Access Law:** Under the Montana Stream Access Law, the public may use rivers and streams for recreational purposes up to the ordinary high water marks. Although the law gives recreationists the right to use rivers and streams for water-related recreation, it does not give them the right to enter private lands bordering those streams or to cross private lands to gain access to streams without landowner permission.

FWP recommends that recreationists obtain landowner permission to cross private land to access a stream. Complete rules are available at any FWP office.

**Montana Trespass Law:** Montana's trespass law states that a member of the public has the privilege to enter private land only:

- With the explicit permission of the landowner or his/her agent, or
- When the landowner has failed to post a no-trespassing notice or mark legal accesses with 50 square inches of orange.

#### General Information For Anglers

Catch-and-Release Angling: Waters designated catch-and-release for one or more species of fish require that those fish be immediately released alive. Before you start fishing in these waters, consider the following in order to give the fish you release the best possible chance to survive: 1) Artificial lures are preferred over bait to reduce deep hooking and catch-and-release mortality; 2) Single hooks are preferred over treble or multiple hooks because they are easier and quicker to remove; 3) Barbless hooks are recommended over barbed hooks because they are easier to remove and reduce release time; 4) Heavier gear is preferred over lighter gear because it makes

it easier to land fish; and 5) Rubber or neoprene nets are preferable because they are less likely than nylon nets to catch hooks which increases release time.

Fishing From Boats/Vessels, Float Fishing and Float Outfitting are regulated on some rivers and streams (see District Exceptions for regulated waters). These regulations apply as follows:

- When a water is closed to "Fishing From Boats/Vessels," an angler may not fish while on any boat or vessel. However, an angler may use a boat or vessel to access wade fishing opportunities. The angler must be completely out of the boat or vessel while wade fishing.
- When a water is closed to "Float Fishing," an angler may not fish from a boat or vessel, and may not wade fish in the river or stream, or from the bank or shoreline of the river or stream, when fishing access is gained by boat or
- When a water is closed to "Float Outfitting," the operation of any boat or vessel for the commercial purpose of float fishing by a fishing outfitter or fishing guide is prohibited.

#### River Etiquette

- Be aware that boat access areas can be busy places; you may wish to fish in a location that is less congested.
- Do not encroach on another angler's space. Use the "visual rule of crowding" and attempt to keep out of sight of other anglers, if at all possible.
- Try not to monopolize a good fishing spot on the river. Fish for a while, then move on.
- Boats should always yield to wade anglers, however, there are instances when the wading angler should yield to floaters, such as when there is no other channel for the floaters to navigate.
- When possible, avoid using the streambed as a pathway. This type of foot traffic can cause damage to the fragile aquatic habitat. Anglers should use the shoreline to travel from one point to the other, if doing so doesn't violate trespass and stream access laws.

Fishing Methods: Fish may be taken only by hook and line or other approved methods. Regulations for the taking of fish are listed in the standard regulations for each fishing district (see pages 21, 49 & 76).

#### Releasing Fish

#### To ensure a released fish has the best chance for survival:

- Play the fish as rapidly as possible. Do not play it to total exhaustion.
- Keep the fish in water as much as possible when handling and removing the hook.
- Remove the hook gently. Do not squeeze the fish or put your fingers in its gills. There are release devices available from most sporting/fishing stores to assist you, and the use of barbless hooks makes releasing fish easier.
- Set the hook quickly to avoid deep hooking the fish. If the fish is deeply hooked and must be released by regulation, cut the line inside the mouth opening. Do not yank the hook out, as some fish will survive with hooks in them. Anglers should strongly consider keeping fish deeply-hooked in the throat or gills if allowed by regulations on that waterbody.
- Release the fish only after it has gained its equilibrium. If necessary, gently hold the fish upright in the current facing upstream and move it slowly back and forth.
- Release the fish in guiet water close to the area where it was hooked.

#### Lake/Reservoir fishing from boats:

 Fish caught from deep water may be unable to vent their air bladder and may "bloat." Puncturing the air bladder or "fizzing" is not recommended because it may cause infections. A simple release tool will facilitate releasing the fish in deep water and recompressing it quickly. All you need is a 50-foot cord, a weight and a hook. Dull the hook, flatten the barb and attach the hook inline just above the weight with knots at the hook eye and bend. The hook should be pointing down toward the weight. Place the hook over the lower jaw of the fish and let the weight drop, pulling the fish down rapidly. A tug on the cord will release the fish.

Disposal of Dead Fish and Fish Entrails: When you are in a boat on the water and fishing, it is acceptable to dispose of fish entrails in deep water in the lake, reservoir or river. When you are near or on the shore or bank, it is recommended that you bag all fish remains and dispose of the bag in an appropriate garbage receptacle. Help keep the shoreline clean for others. It is unlawful to discard game fish; however, dead non-game fish may be treated like fish entrails for disposal purposes (puncture the bladder first so the fish will sink).

Check Stations: Anglers and hunters are required to stop as directed at all designated check stations on the way to and from fishing and hunting areas, even if they have no fish or game to be checked.

Family Fishing Waters: Numerous waters across the state provide excellent fishing opportunities for young anglers. A few waters have been set aside exclusively for the use of young anglers. Waters posted as Family Fishing Waters are open to fishing during the entire year to persons 14 years of age and younger only with the exception of Indian Road Pond near Townsend (see District Exceptions). One rod allowed per child. There are 64 Family Fishing Waters in Montana. Check the FishMT tab on the FWP website for all Family Fishing Waters.

Federal Wildlife Refuges: Certain waters on Federal Wildlife Refuges may have special rules. Specific information may be obtained from the headquarters of the federal refuge involved.

**Measuring Fish:** Measure the greatest length from the tip of the nose to the tip of the tail. Place the fish on a flat surface and squeeze the lobes of the tail fin together so as to achieve the greatest length. Do not measure over the curve of the body.

Tagged Fish: It is legal to harvest a radio tagged fish, however, the radio tag must be returned to FWP. If you catch a tagged fish, please report the following information to any Fish, Wildlife & Parks office or online at fwp.mt.gov/fish/ anglingData/taggedFishForm.html

- 1. The tag's number and color;
- 2. The date the fish was caught;3. The species of the fish;
- 4. The fish's length and weight (close as possible);
- 5. Location of the catch (the body of water and distance from nearest landmark):
- 6. Whether the fish was kept or released; and
- 7. The name and address of the angler.

#### Thank You Anglers And Motorboaters!

The Sport Fish Restoration (SFR) Program provides grant funding to all state fish and wildlife agencies for fishery projects, boating access, and aquatic education. The Program is authorized by the Sport Fish Restoration Act of 1950, also known as the Dingell-Johnson Act in recognition of the original bill sponsors. Annually, FWP receives in excess of \$8 million in SFR funds.

The SFR Program was created to assist states with restoration and management of our nations fisheries, and was modeled after the successful Wildlife Restoration Program of 1937. Funding for the Program comes from tax revenues collected from the sale of fishing equipment, motorboat and small engine fuels.

Every time you purchase fishing equipment or fuel for your boat, you are supporting fisheries management and motorboat access programs in Montana.

The SFR Program represents one of the most successful user-pay, user-benefit programs in the nation.



#### **Sport Fish Consumption Guidelines**

The Montana Department of Public Health and Human Services (DPHHS) has issued advisories for the consumption of fish from certain Montana waters. Fish from some Montana waters contain levels of chemicals that may be especially harmful to young children, nursing mothers, and childbearing women or persons frequently consuming fish. Information, advice and additional details about fish consumption is available from the DPHHS, telephone 406-444-2837. This information is also available in a brochure titled "Montana Sport Fish Consumption Guidelines" which can be obtained at any FWP office and many license providers, or on the FWP website at: fwp.mt.gov/fwpDoc.html?id=28187



Waters with a fish consumption advisory and an exception to the standard fishing regulations are identified with a fish icon to help you identify places to pay special attention to when harvesting fish.

#### **General Guidelines to Reduce Your Health Risk**

- Keep smaller fish for eating. They typically taste better and have had less time to accumulate contaminants than older, bigger fish.
- Eat smaller meals when you eat big fish and eat them less often.
- Eat fish that are less likely to be contaminated. Contaminants such as mercury and PCBs build up in large predatory fish such as Walleye and Lake Trout. Their prey, such as Yellow Perch and Rainbow Trout, have less contaminants.
- Clean and cook your fish properly. Trim fish to remove fatty portions. Cook fish in a way that drains juices away from the meat.



#### The following waterbodies contain fish species with consumption advisories. More detailed information is available on the FWP website: fwp.mt.gov/fwpDoc.html?id=28187

		, , ,	
Alder Gulch	Cooney Reservoir	Lake Frances	Noxon Rapids Reservoir
Bair Reservoir	Crystal Lake	Lake Helena	Petrolia Reservoir
Belt Creek	Dry Fork Belt Creek	Lake Koocanusa	Pishkun Reservoir
Big Spring Creek	East Fork Reservoir	Lake Marlin	Prickly Pear Creek
Bighorn Lake and	Firehole River	Lake Mary Ronan	Seeley Lake
Afterbay Reservoir	Flathead Lake	Lake McDonald	Silver Creek
Blacktail Creek	Flint Creek	Lee Metcalf Pond NWR	Snow Creek
Boulder River	Fort Peck Reservoir	Leigh Lake	South Sandstone
Bowman Lake (Glacier NP)	Fred Burr Creek	Libby ponds	Reservoir
Browns Gulch	Fresno Reservoir	Lower Stillwater Lake	St. Mary Lake
Bynum Reservoir	Georgetown Lake	Lower Willow Creek	Swan Lake
Cabinet Gorge Reservoir	Gibbon River	Reservoir	Thompson Falls
Canyon Ferry Reservoir	Harrison Lake (Glacier NP)	Madison River	Reservoir
Carpenter Creek	Hauser Reservoir	Martinsdale Reservoir	Tongue River
Castlerock Lake	Hebgen Reservoir	Medicine Lake NWR	Reservoir
Cataract Creek	Holter Reservoir	Missouri River	Upper Two Medicine
Chrome Lake	Island Lake	Mountain View Lake	Waterton Lakes
Clark Canyon Reservoir	Lake Elwell aka	Mystic Lake	Whitefish Lake
Clark Fork River	Tiber Reservoir	Nelson Reservoir	Yellowstone River near
Clear Lake		Ninepipes Pond NWR	Powder River

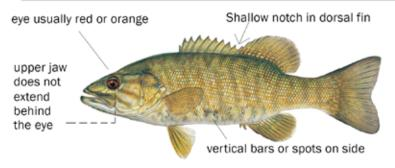
## **Know your Montana Bass!**

FWP has different regulations for many bass fisheries. Both species sometimes utilize similar habitats and are especially vulnerable to angling in the spring while they are spawning. Some waterbodies have restrictive limits during the spawning season. Before fishing, check the regulations for where you are fishing and study the differences between **Largemouth Bass** and **Smallmouth Bass**.

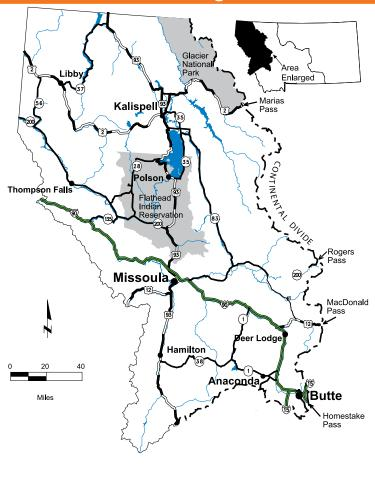
### **Largemouth Bass**



## **Smallmouth Bass**



#### **Western Fishing District**



Areas excluded from fishing districts. Additional regulations may apply. Other federal or tribal permits may be required.

#### The Western Fishing District includes all waters in Montana west of the Continental Divide.

Columbia River Basin - Inspection Prior to Launch: All watercraft crossing the Continental Divide into the Columbia River Basin are required to be inspected prior to launch.

For additional information about fishing in this district, please call the following regional headquarters Monday-Friday 8:00 a.m. - 5:00 p.m.:

Kalispell	406-752-5501
Missoula	
FWP Headquarters	406-444-2449
Hearing Impaired (use Montana Relay)	

#### **Western District Standard Regulations**

**Beaver Ponds:** Beaver ponds on streams are governed by the same regulations that govern the streams.

**Boat and Motor Restrictions:** All passengers under the age of 12 must wear a personal floatation device (PFD) at all times when the boat is in motion if the boat is less than 26 feet long. A wearable, U.S. Coast Guard approved PFD must be available for each occupant of any boat.

Closed Waters: Waters operated as fish hatcheries and rearing ponds by FWP and the US Fish and Wildlife Service shall be closed to fishing at all times. Waters in which FWP operates fish traps and other structures are closed to fishing as posted. Certain water-supply lakes, streams and hazardous areas are also closed as posted.

Dam Closures and Use Restrictions: In the interest of public health and safety, certain areas above and below most dams are closed to the public. These restrictions include areas where no public access is allowed below the ordinary high-water mark. The restricted areas are identified and delineated by signs and/or boat restraining systems.

The following dams are closed to all boating, sailing, floating, swimming, fishing or other recreational activity as marked by boat restraining systems or as posted to restrict access. Other dams not listed here may also be posted for restricted access. For more information call the FWP Fishing Access Coordinator at 406-444-2449, or contact the Army Corp of Engineers (ACOE) 406-293-7751, x255, AVISTA 1-800-227-9187, Bureau of Reclamation (BOR) 406-387-5241, CSKT 406-883-2888, Northwestern Energy (NWE) 888-467-2669 or PacificCorp Energy 503-813-6666.

Big Fork Dam
(PacifiCorp, Lake County)
Hungry Horse Dam
(BOR, Flathead County)
Kerr Dam
(CSKT, Lake County)
Libby Dam
(ACOE, Lincoln County)
Noxon Rapids Dam
(AVISTA, Sanders County)
Thompson Falls Dam
(NWE, Sanders County)

**Flathead Indian Reservation:** A tribal permit is required to fish on waters within the boundary of the Reservation. Call tribal headquarters at 406-675-2700 for information.

Irrigation Canals and Ditches: Man-made irrigation canals and ditches are open to fishing year round unless stated otherwise in exceptions to standard regulations. The same daily and possession limits apply to them as for rivers/ streams. Anglers need to be aware that the Montana Stream Access Law does not apply to canals and ditches. Under Montana's trespass law, permission to access these waters is implied if the land is not posted, but that implied permission may be revoked at any time. It is best to obtain the explicit permission of the landowner. Where ditches cross land belonging to others, rights of the ditch owner versus those of the landowner vary. Therefore, always obey any sign clearly marking the ditch as closed to public access or fishing.

Reservoirs: Under normal operations, reservoir pool elevation, surface acreage and the mouths of the inlet stream(s) are expected to vary throughout the year. An imaginary line connecting the reservoir shoreline across the mouth of the stream marks the boundary between reservoir and stream/river, and the boundary will move as reservoir levels change. Streams are defined by a sloped streambed that results in a defined current flow between two discernible stream banks. Stream regulations apply upstream from the mouth of the reservoir and often are managed under seasons, limits and special regulations that differ from the reservoir regulations.

**Sloughs:** Sloughs with surface water connecting to a river at any time during the year fall under the river regulations for that river, unless listed under the

exceptions. Sloughs with no surface water connecting to a river at any time during the year fall under standard lake limits unless listed under the exceptions.

Transporting Live Fish: An import permit is required to bring live fish into Montana. It is unlawful to possess or transport live fish away from the body of water in which the fish were taken except for transportation of fish for valid (approved) commercial purposes or as authorized by FWP.

#### **Methods of Taking Fish**

- A valid fishing license is required for all types of fishing.
- Spears and bows count as lines for purposes of determining line limits.
- All unattended fishing devices (crayfish traps, minnow traps, fish traps, setlines, etc.) must have the angler's name and phone number or name and ALS# attached.

#### **Hook and Line Limits**

#### Open Water

#### Rivers and Streams

•1 line with 2 hooks per line, with or without a rod. The rod or line must be attended and in the angler's immediate control.

#### Lakes and Reservoirs

• 2 lines with 2 hooks per line, with or without a rod. Each line must be attended and in the angler's immediate control.

#### Ice Fishing

#### Lakes and Reservoirs

• 2 lines with 2 hooks per line on all lakes and reservoirs open to fishing. When a line is used through the ice, the angler need not be in immediate control but must be in the vicinity and in visual contact with the line.

#### Size of Hole

- In waters not open to spearing, the maximum size hole that may be used for ice fishing is 144 square inches or 12 inches in diameter.
- There is no size limit for a hole used for fishing with a spear.

**Shelters:** It is unlawful to use any ice fishing shelter not conforming to the following rules:

Definition/use: Any hut or enclosure constructed of any material, except ice or snow, for the purpose of ice fishing.

Identification: Identification must be painted on or otherwise affixed to all unattended shelters in legible, 2-inch letters plainly visible at a distance of 100 feet. Identification must include the owner's name and address, name and phone number, or 9/10-digit ALS number. Attended shelters at Brown's Lake and Georgetown Lake must also be identified.

Inspection: Each closed shelter shall have a door that an officer may readily open from the outside for inspection when it is occupied.

Waste and Rubbish Disposal: Owners and occupants of shelters are required to keep their shelters (and the area immediately around them) free from rubbish and trash. Anglers must remove waste materials before they leave for the day.

Removal: Daily removal of shelters is required on:

Browns Lake (near Ovando)

Echo Lake (near Anaconda)

Georgetown Lake

Removal After the Season: The owner of an ice fishing shelter shall remove it from the ice before it becomes irretrievable at the end of the season, or within five days from receipt of notification from FWP to remove the shelter.

Bow and Arrow: All waters are closed to bow-and-arrow taking of game and non-game fish, except as noted under District Exceptions.

Crossbows: Unlawful.

**Nets and Traps:** Landing nets may be used for landing hooked fish. See Bait Regulations for use of nets to harvest bait fish.

**Setlines:** Setlines (unattended lines) are not allowed in the Western Fishing District.

**Snagging:** All waters are closed to snagging of game and non-game fish, except as otherwise noted under District Exceptions.

**Spearing:** All waters are closed to spearing of game and non-game fish except as otherwise noted under District Exceptions.

#### **Bait Regulations**

- Game fish, including Yellow Perch, may <u>not</u> be used as bait except as authorized below under Dead Bait.
- Possession of live fish or use of live fish as bait is prohibited in the Western Fishing District.
- It is unlawful to release live bait of any kind into Montana waters; do not empty any live bait containers at your fishing site.
- Non-game fish except Sculpins (genus Cottus), Carp, Goldfish and Rainbow Smelt may be taken for use as dead bait in the following manner:
  - with hook and line; or
  - with seines no larger than 12 feet by 4 feet; or
  - with minnow traps (the dimensions shall not exceed 24 inches x 12 inches x 12 inches); or
  - with cast nets (maximum 6-foot radius) and dip nets (no larger than 3 feet x 3 feet).
- See Commercial Fishing License requirements for information on commercial harvest permits.
- All unattended fishing devices (Crayfish traps, Minnow traps, fish traps, setlines, etc.) must have the angler's name and phone number or name and ALS# attached.

#### **Dead Bait**

- Non-game fish that are freshly killed or have been preserved by freezing, salting or pickling may be used whole or in pieces as bait on all waters not restricted to artificial lures only. Sculpins (genus Cottus) may not be used as bait, live or dead, in the Western Fishing District.
- Whole game fish may not be used as bait.
- Parts/pieces of Bass, Burbot (Ling), Black Crappie, Northern Pike, or Yellow Perch may be used as bait if edible portions are not wasted.
- The eggs of Char, Cisco, Arctic Grayling, Salmon or Trout may be used as bait. Other parts/pieces of Salmonids may not be used as bait.

#### **Live Bait**

- Live bait fish may not be imported into Montana without authorization from FWP
- Live animals such as meal worms, red worms, night crawlers, leeches, maggots, crayfish, reptiles, amphibians and insects may be used as bait on all waters not restricted to artificial lures only.
- Leeches may only be imported into Montana from FWP-approved leech dealers. Anglers who import leeches must have in their possession a bill-of-sale (a receipt) from the approved out-of-state leech dealer when fishing with leeches in Montana. A list of approved out-of-state leech dealers may be obtained from FWP by calling 406-452-6181.
- No fish species may be used as live bait in the Western Fishing District.

#### **General Regulations**

Possession limit means the number of fish that you may possess at any time in any form: fresh, stored in freezers or lockers, salted, smoked, dried, canned or otherwise preserved. It is unlawful to preserve fish (salted, smoked, dried, canned, or otherwise preserved) before taking them to your permanent residence (the physical abode or structure you maintain as your principal, legal residence) unless those fish can be counted. Mobile recreational vehicles, travel trailers, tents or storage/freezer lockers do not qualify as permanent residences. No person may sell or take for the purpose of sale any fish except as authorized in commercial fishing regulations.

Daily limit means the number of fish you may legally take during a calendar day. It is unlawful to exceed the standard daily limit unless the regulations for the water body where you are fishing specify a different limit. "Legally taken" means fish caught and not immediately released alive. Where catch-and-release is allowed, fish immediately released alive are considered not taken. A fish when landed and not immediately released becomes part of the daily limit of the person originally hooking the fish, even if the fish is donated to another person. If you receive fish from another angler, those fish also become part of your daily limit. You may possess the daily limit allowed only for the body of water on which you are fishing.

#### Handling and Transporting Legally Taken Fish

While a person is fishing, or while on the water or on the ice:

- All fish in possession must be visibly identifiable to species.
- All fish in possession must be whole with head, skin, fins and tail attached. Gills and entrails may be removed (see Disposal of Dead Fish and Fish Entrails on page 16).
- This doesn't prohibit the consumption of fish on the ice or water. However, the fish consumed are part of your daily limit.

Once off the water or ice, fish may be dressed and filleted for transport to your permanent residence, unless size limits apply, under the following conditions:

- All fish can be counted and identified. Two fillets will be counted as one fish. If the catch is frozen prior to transport, each fish or fillet must be packaged so it can be counted.
- Salmonids (Trout, Salmon, Arctic Grayling, Char and Whitefish); the entire skin must be attached to the fillet for identification.

#### **General Fishing Seasons and Hours**

#### Fishing Hours

• Fishing is allowed at all hours during open fishing seasons unless otherwise specified in District Exceptions to Standard Regulations.

#### Fishing Season: Rivers and Streams

• Open third Saturday in May through November 30 unless otherwise specified in District Exceptions to Standard Regulations.

#### Fishing Season: Lakes and Reservoirs

• Open entire year unless otherwise specified in District Exceptions to Standard Regulations.

#### **Western District Standard Daily and Possession Limits**

Each angler may take all of the limits listed in the chart, unless otherwise noted in the Western District Exceptions. For species not listed, there are no limits on the number of fish that may be taken or possessed. Check for exceptions to the standard regulations in the following pages.

Anglers who move from one fishing water to another may possess the limit of fish

allowed only for the water on which they are currently fishing.

Species		Daily and Possession Limits	
	<b>Brook Trout</b>	20 daily and in possession.	
Т	Bull Trout	All waters are closed to angling for Bull Trout and all fish must be immediately released unless otherwise authorized in the Western District Exceptions. See Special License Requirements on page 13. Note: Federal rules prohibit the attempted take of Bull Trout unless specifically authorized by state or tribal regulation.	
R O U T	Combined Trout includes Brown Trout, Rainbow Trout, Golden Trout and Arctic Grayling	Lakes/Reservoirs: 5 daily and 10 in possession, only 1 over 22 inches daily and in possession.  Rivers/Streams: 5 daily and in possession, only 1 over 14 inches.	
	Cutthroat Trout (see page 96 for id key)	Lakes/Reservoirs: 3 daily and in possession, no size limit. Rivers/Streams: 3 daily and in possession, none over 12 inches.	
	Lake Trout	20 daily and 40 in possession.	
Largemouth Bass		5 daily and in possession only 1 greater than 12 inches. Third Saturday in May through June 30: 1 daily and in possession, must be over 22 inches.	
Sn	Smallmouth Bass 15 daily and in possession, no size limit all year		
Burbot (ling) 2 daily and in possession.		2 daily and in possession.	
Kokanee Salmon		20 daily and 40 in possession.	
Northern Pike		15 daily and in possession.	
Sturgeon		0 - All waters are closed to angling for Sturgeon. Captured Sturgeon must be released immediately.	
W	hitefish	20 daily and 40 in possession.	

2020 GENERAL FISHING SEASON			
Mostown	Rivers and Streams	Lakes and Reservoirs	
Western District	Open third Saturday in May through November 30, unless otherwise specified in Exceptions to Standard Regulations.	Open all year	

If you don't find the water you are looking for listed in the district exceptions, use the standard regulations for the district you are fishing in.

#### **Western District Exceptions To Standard Regulations**

Check the following list of waters for the body of water you intend to fish in the Western District. If the body of water is not found in the listing of Exceptions, all of the Western District standard seasons, daily/possession limits, and standard regulations apply. Standard regulations apply for species not listed in the Exceptions.

#### Waterbody/Section

#### **Exceptions to Standard Regulations**

#### ALICE CREEK (tributary to Blackfoot River)

- Catch-and-release for Cutthroat Trout.
- Combined trout: 3 daily and in possession, only 1 Rainbow Trout over 14 inches, any size Brown Trout.

#### ANACONDA SETTLING POND SYSTEM -----

See Warm Springs Wildlife Management Area.

#### **ASHLEY LAKE**

#### Entire lake

Salmon: 35 daily and 70 in possession.

#### **Inlet tributaries**

Closed entire year.

#### BEAR CREEK (tributary to Middle Fork Flathead River) --

 Angling is closed within 150-vard radius of the stream mouth June 1 through September 30.

#### **BEAVER CREEK (tributary to Blackfoot River)**

- · Catch-and-release for Cutthroat Trout.
- Combined trout: 3 daily and in possession, only 1 Rainbow Trout over 14 inches, any size Brown Trout.

#### **BELMONT CREEK (tributary to Blackfoot River)** -

- · Catch-and-release for Cutthroat Trout.
- Combined trout: 3 daily and in possession, only 1 Rainbow Trout over 14 inches, any size Brown Trout.
- Artificial lures only within 100-vard radius of mouth.

#### **BIG CREEK AND TRIBUTARIES (tributary to North Fork Flathead River)**

· Closed entire year.

#### **Mouth of Big Creek**

 Angling is closed within 150-yard radius of the stream mouth June 1 through September 30 unless posted at a greater distance.

Waterbody/Section	<b>Exceptions to Standard Regulations</b>
-------------------	---

**BITTERROOT LAKE (see Little Bitterroot Lake)** 

BITTERROOT RIVER (note: river flows south to north) ------

#### **Fishing Regulations**

The ENTIRE Bitterroot River to include the East Fork (downstream from Star Falls) and the West Fork (downstream from Painted Rocks Dam) to the mouth of the river near Missoula. During the Extended Season (December 1 to the third Saturday in May)

- Extended season for Northern Pike and Whitefish and catch-andrelease for all trout open December 1 to third Saturday in May.
- Artificial lures, maggots and/or aquatic insects only. All other live/dead bait prohibited.

West Fork Bitterroot River downstream from Painted Rocks Dam. During General Season (third Saturday in May through November 30).

- Catch-and-release for Cutthroat Trout and Rainbow Trout.
- Brown Trout: 3 daily and in possession.

East Fork Bitterroot River downstream from Star Falls. During General Season (third Saturday in May through November 30).

- Catch-and-release for Cutthroat Trout and Rainbow Trout.
- Brown Trout: 3 daily and in possession.

Bitterroot River from confluence of East and West Forks to the north boundary of the Woodside Bridge FAS. During General Season (third Saturday in May through November 30).

- Catch-and-release for Cutthroat Trout.
- Combined trout: 3 Rainbow or Brown Trout daily and in possession, only 1 over 14 inches.

North Boundary of Woodside Bridge FAS to Florence Bridge. During General Season (third Saturday in May through November 30).

- Catch-and-release for all Trout.
- Artificial lures only.
- Live/dead bait prohibited.

Florence Bridge to mouth of Bitterroot River. During General Season (third Saturday in May through November 30).

- Catch-and-release for Cutthroat Trout.
- Combined trout: 3 Rainbow or Brown Trout daily and in possession, only 1 over 14 inches.

Ditches, canals and sloughs between US 93 and east side highway, and between Hamilton and the Florence Bridge

Regulations are the same as the adjacent river section.

**Recreation Rules** (see fwp.mt.gov/recreation/permits/floating/ and signs on site for more information)

#### **West Fork Bitterroot River and upper Bitterroot River**

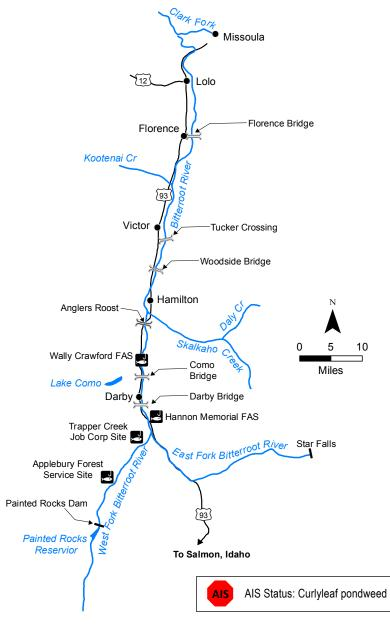
No commercial floating or fishing June 1 to September 15 from:

- Painted Rocks Dam to Applebury Forest Service Site on Fridays.
- Applebury Forest Service Site to Trapper Creek Job Corps site on Saturdays.
- Trapper Creek Job Corps site on to Hannon Memorial FAS on Sundays.
- Hannon Memorial FAS to Wally Crawford FAS on Mondays.

No floating of any kind July 1 to September 15 from:

• Painted Rocks Dam to Applebury Forest Service Site on Fridays.

## **Bitterroot River**



Note: The Bitterroot River flows from south to north; downstream is to the north.

If you don't find the water you are looking for, use the Standard Daily & Possession Limits on p 24.

#### BLACKFOOT RIVER AND TRIBUTARIES

## Mainstem and all tributaries except the Clearwater River. During the General Season (third Saturday in May through Nov 30)

- · Catch-and-release for Cutthroat Trout.
- Combined trout: 3 daily and in possession, only 1 Rainbow Trout over 14 inches long, any size Brown Trout. (See Clearwater River Drainage for exception.)
- Artificial lures only within 100-yard radius of the mouths of Belmont Creek, Copper Creek, Gold Creek, Monture Creek and North Fork Blackfoot River.

## Mainstem only during the Extended Season (Dec 1 to the third Saturday in May

- Extended season for Mountain Whitefish and catch-and-release for trout open December 1 to third Saturday in May. Tributaries are closed to fishing during the extended season.
- Artificial lures and/or maggots only.
- All other live/dead bait prohibited.

## Mainstem from Landers Fork mouth downstream to the confluence with the Clark Fork River

 Catch-and-release for Brook Trout. (This regulation is a result of Bull Trout being misidentified and harvested as Brook Trout. Brook Trout are very rare in this section of river whereas Bull Trout are common.)

#### **BLANCHARD LAKE (near Whitefish)**

- Northern Pike: 5 daily and in possession, 4 less than 28 inches and 1 greater than 36 inches.
- Bass: 1 daily and in possession, must be over 22 inches.

#### BOOTJACK LAKE (near Whitefish) ---

- Open April 1 through November 30.
- Combined trout: 1 daily and in possession, 22-inch minimum.
- Artificial lures only.

#### **BUFFALOHEAD POND**

 Catch-and-release for trout, except anglers 14 years of age or younger may take 5 trout daily, 10 in possession.

#### BULL LAKE (near Troy) -----

- Northern Pike: no limit.
- Spearing: open for Northern Pike through the ice only.

#### CABINET GORGE RESERVOIR -----

• (See Clark Fork River Mouth of Thompson River to Idaho Border)

#### CEDAR CREEK (tributary to Clark Fork River) -----

• Artificial lures only, including within a 100-yard radius of the mouth.

#### CHAMBERLAIN CREEK (tributary to Blackfoot River) ------

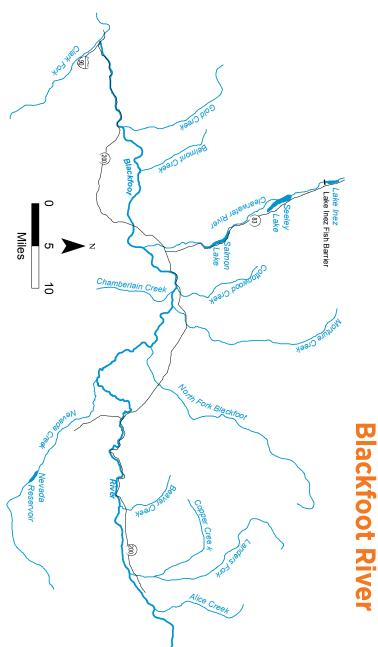
- · Catch-and-release for Cutthroat Trout.
- Combined trout: 3 daily and in possession, only 1 Rainbow Trout over 14 inches, any size Brown Trout.

#### **CHURCH SLOUGH**

- Open entire year.
- Combined trout: 5 daily and in possession, only 1 over 22 inches.
- Catch-and-release for Cutthroat Trout.
- Hook and Line: 2 rods and/or lines with up to 2 hooks per line all year.

#### CIBID LAKE ----

• Combined trout: 4 under 12 inches and only 1 over 22 inches daily and in possession.



#### Upstream from Perkins Lane Bridge, near Warm Springs

- · Open entire year.
- Catch-and-release only.
- Artificial lures only.
- Closed to fishing from boats/vessels.

#### Perkins Lane Bridge, near Warm Springs, to mouth of the Flathead River

During the General Season (third Saturday in May through Nov 30):

- Catch-and-release for Cutthroat Trout.
- Northern Pike: no Limit.
- Combined trout: 3 daily and in possession, only 1 over 14 inches long,
- Artificial lures only within a 100-yard radius of the mouths of Rattlesnake Creek, Petty Creek, Fish Creek, Cedar Creek, Dry Creek, Trout Creek and St. Regis River.

During the Extended Season (Dec 1 to the third Saturday in May):

- Extended season for Northern Pike and Whitefish and catch-andrelease for trout open December 1 to third Saturday in May.
- Artificial lures and/or maggots only.
- All other live/dead bait prohibited.

#### Mouth of Flathead River to mouth of Thompson River

- Open entire year.
- Catch-and-release for Cutthroat Trout.
- · Bass: open entire year, 5 daily and in possession, no size limit.

## Mouth of Thompson River to Idaho Border (includes Thompson Falls, Noxon Rapids, and Cabinet Gorge Reservoirs)

- Open entire year.
- Combined trout: Standard lake daily and possession limits apply.
- Catch-and-release for Cutthroat Trout.
- Bass: 5 daily and in possession; except June 15 through July 15 only 1 daily and in possession, 22 inch minimum.
- Walleve: no limit.
- Hook and Line: 2 lines with up to 2 hooks per line all year.

CLEARWATER RIVER AND TRIBUTARIES (lakes not included, see exceptions for individual lakes elsewhere)

## Clearwater River upstream from the Salmon Lake inlet and all tributaries of the Clearwater River except the West Fork and Marshall Creek

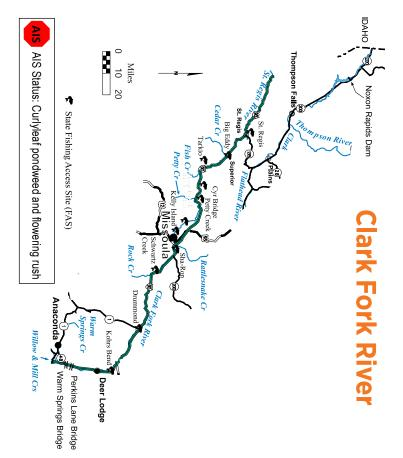
- Closed to fishing from Rainey Lake fish barrier downstream for 100 yards.
- Catch-and-release for Cutthroat Trout.
- Northern Pike: no limit, open to spearing.
- Snagging: open for Kokanee Salmon from Lake Alva outlet to Lake Inez inlet and from Lake Inez outlet to Seeley Lake inlet from September 15 through November 30. Closed to snagging from Seeley Lake outlet to Salmon Lake inlet.

NOTE: Clearwater River sections between lakes are closed to fishing from Dec. 1 until the third Saturday in May. This includes the Clearwater River section from outlet of Seeley Lake at Riverview Drive Bridge ("Dogtown") downstream to inlet of Salmon Lake.

## Clearwater River from Salmon Lake outlet to mouth of the Clearwater River, including Blanchard Lake and Elbow Lake

- Open entire year.
- Catch-and-release for Cutthroat Trout.
- Combined Trout: 3 daily and in possession, only 1 Rainbow Trout over 14 inches.
- Northern Pike: no limit, open to spearing.
- 30 | If you see this icon, turn to page 17 for information on Sport Fish Consumption Guidelines.

If you don't find the water you are looking for, use the Standard Daily & Possession Limits on p 24.



#### **COAL CREEK AND TRIBUTARIES (tributary to North Fork Flathead River)**

Closed entire year.

#### **COPPER CREEK (tributary to Blackfoot River)**

- Catch-and-release for Cutthroat Trout.
- Combined trout: 3 daily and in possession, only 1 Rainbow Trout over 14 inches, any size Brown Trout.
- Artificial lures only, including within a 100-yard radius of the mouth.

#### **COTTONWOOD CREEK (tributary to Blackfoot River)**

- Catch-and-release for Cutthroat Trout.
- Combined trout: 3 daily and in possession, only 1 Rainbow Trout over 14 inches, any size Brown Trout.

#### DALY CREEK (tributary to Skalkaho Creek)

· Catch-and-release for Cutthroat Trout.

#### **DRY CREEK (tributary to Clark Fork River)**

Artificial lures only within 100-yard radius of the mouth.

#### Waterbody/Section **Exceptions to Standard Regulations**

#### DRY BRIDGE POND ---

 Catch-and-release for trout, except anglers 14 years of age and younger may take 1 trout daily and in possession.

#### DUNHAM CREEK (tributary to Monture Creek, Blackfoot drainage) ----

- · Catch-and-release for Cutthroat Trout.
- Combined trout: 3 daily and in possession, only 1 Rainbow Trout over 14 inches, any size Brown Trout.
- Artificial lures only.

#### EAST FORK BITTERROOT RIVER DOWNSTREAM FROM STAR FALLS ----

- Catch-and-release for Rainbow Trout and Cutthroat Trout.
- Brown Trout: 3 daily and in possession.
- Extended season for Northern Pike and Whitefish and catch-andrelease for trout open December 1 to third Saturday in May with aquatic insects, maggots and/or artificial lures only.

#### EAST FORK RESERVOIR ---

Cutthroat Trout: 2 fish daily and in possession, only 1 over 14 inches.

#### ECHO LAKE (near Anaconda)

- Open third Saturday in May through March 31.
- Combined trout: 5 daily and in possession, includes Brook Trout.

#### ECHO LAKE (near Bigfork) -----

• Spearing: open for Northern Pike through the ice only, daily limit of 2.

#### ELK CREEK (tributary to Swan River) --

Closed entire year.

#### EMILY SPRINGS (tributary to Georgetown Lake)

Closed entire year.

#### **EUREKA POND ----**

• Catch-and-release for trout, except anglers 14 years of age and younger may take 1 trout daily and in possession.

#### FENNON SLOUGH

- Open entire year.
- Combined trout: 5 daily and in possession, only 1 over 22 inches.
- Catch-and-release for Cutthroat Trout.
- Hook and Line: 2 rods and/or lines with up to 2 hooks per line all year.

#### FISH CREEK AND TRIBUTARIES (Clark Fork River drainage) ----

#### **Entire drainage**

• Artificial lures only, including within a 100-yard radius of the mouth.

#### Mainstem downstream of the confluence of the South and West forks

- · Catch-and-release for Cutthroat Trout.
- Combined trout: 3 daily and in possession, only 1 Rainbow Trout over 14 inches, any size Brown Trout.

#### FISHTRAP CREEK AND TRIBUTARIES (Thompson River drainage)

#### **Excluding Fish Trap Lake**

- Combined trout: 3 daily and in possession, none over 10 inches.
- · Artificial lures only.

#### Catch-and-release for Cutthroat Trout.

- Lake Trout: 100 daily and in possession, only 1 over 36 inches, and all fish 30 to 36 inches must be released.
- Lake Whitefish: 100 daily and in possession.
- Yellow Perch: No limit, only 10 daily over 10 inches. No possession limit.
- NOTE: A Flathead Indian Reservation Tribal Permit is required to fish. on the southern portion of the lake. Check Tribal Fishing regulations for the south portion of the lake.

#### **FLATHEAD RIVER**

Mainstem Flathead and tributaries, from confluence of North and Middle Forks to Highway 2 Bridge upstream of Teakettle FAS

• Single-pointed hooks only. No treble or double hooks. Anglers may remove treble or double hooks from the lure and replace them with a single hook, or the shanks may be cut off the other hook points to leave a single hook. Lures with multiple hook attachments may still be used but any treble hook must be replaced by a single hook.

#### Flathead Indian Reservation boundary to mouth

- Open entire year.
- Bass: open entire year, 5 daily and in possession, no size limit.

#### Confluence of the North and Middle forks (near Blankenship Bridge) downstream to Flathead Lake

- Open entire year.
- No intentional fishing for Bull Trout.
- Catch-and-release for Cutthroat Trout.
- Northern Pike: February 28 to third Saturday in May closed to intentional fishing for Northern Pike.
- Rainbow Trout: 5 daily and in possession.
- Whitefish: 100 daily and in possession.
- From December 1 to third Saturday in May, maggots and artificial lures only, no artificial lures can be scented (infused, saturated, or applied).

#### FLATHEAD RIVER SLOUGHS

#### Brenneman, Church, Egan, Fennon, Half Moon, McWennegar, Mill, and Rose Creek

- Open entire year.
- Rainbow Trout: 5 daily and in possession.
- Catch-and-release for Cutthroat Trout.
- Hook and Line: 2 rods and/or lines with up to 2 hooks per line and no bait restrictions all year.

#### FLINT CREEK

#### **Downstream from Georgetown Lake**

 Extended season for Whitefish and catch-and-release for trout open December 1 to third Saturday in May with artificial lures and/or maggots only.

#### FRED BURR LAKE (Granite County)

#### Philipsburg water supply

· Closed entire year.

#### FRENCHTOWN POND

· Catch-and-release for bass.

the Standard Daily & Possession Limits on p If you don't find the water you are looking for, use If you don't find the water you are looking for, use the Standard Daily & Possession Limits on p 24.

#### GEORGETOWN LAKE

- Open third Saturday in May through March 31, except for the South and East shoreline area which is only open July 1 through March 31.
   South and East shoreline areas described as follows: all waters from the shore or within 100 yards of shore in the area extending from a point 200 yards west of Denton's Point Marina (along the shore, including all of Stuart Mill Bay) to a point 200 yards north from the mouth of North Fork Flint Creek.
- Combined trout, includes Brook Trout: 5 daily and in possession, of which only 1 may be a Brook Trout. Only Brook Trout over 16 inches can be kept.
- Kokanee Salmon: no daily or possession limit.

## Tributaries to Georgetown Lake (Hardtla, North Fork Flint, and Stuart Mill creeks)

- Open July 1 through November 30.
- Emily Springs: closed entire year.
- · Catch-and-release for Brook Trout.

#### **GERMAN GULCH**

#### **Mainstem and tributaries**

Catch-and-release for Cutthroat Trout

#### **GOAT CREEK (tributary to Swan River)**

Closed entire year.

#### GOLD CREEK (tributary to Blackfoot River)

- Catch-and-release for Cutthroat Trout.
- Combined trout: 3 daily, only 1 Rainbow Trout over 14 inches, any size Brown Trout.
- Artificial lures only, including within 100-yard radius of the mouth.

#### **GRANITE CREEK AND TRIBUTARIES (Middle Fork Flathead River drainage)**

Closed entire year.

**GRAVE CREEK AND TRIBUTARIES (near Eureka including Clarence Creek** and Blue Sky Creek) ----

#### Upstream of Highway 93 bridge

Open third Saturday in May through August 15.

#### Downstream of Highway 93 to mouth

- Snagging: open for Kokanee Salmon from September 15 through November 30.
- Kokanee Salmon: 20 daily and 40 in possession.

#### HANDKERCHIEF LAKE -----

Catch-and-release for Arctic Grayling.

## HARDTLA CREEK (tributary to Georgetown Lake) -----

- Open July 1 through November 30.
- Catch-and-release for Brook Trout.
- Combined trout: 5 daily and in possession.

#### **HEIRONYMOUS POND**

• Combined trout: 3 daily and in possession, includes Cutthroat Trout and Brook Trout.

#### HERRIG CREEK (tributary to Little Bitterroot Lake) ------

Closed entire year.

#### HOLLAND CREEK ---

#### Mouth on Holland Lake upstream to the Falls

Closed entire year.

#### HORSESHOE LAKE (near Ferndale) -----

Catch-and-release for bass.

#### HORSESHOE LAKE (Thompson Chain of Lakes) -----

• Tiger Muskie: 1 daily and in possession, must be over 40 inches.

#### HUNGRY HORSE RESERVOIR -----

#### Dam to Crossover Boat Ramp

• Bull Trout: 1 daily and in possession from the third Saturday in May through August 15, maximum of 2 fish per license year. Catch-andrelease the rest of the year with a Hungry Horse/South Fork Flathead permit validation on fishing license. A Hungry Horse/South Fork Flathead Bull Trout Catch Card must be in possession when fishing for Bull Trout. See Special Licenses requirements for application information. All Bull Trout must be released immediately or killed and counted as your limit when harvest is allowed. It is unlawful to possess a live Bull Trout for any reason.

#### HUNGRY HORSE RESERVOIR TRIBUTARIES -----

See South Fork Flathead River Drainage regulations.

#### JOB CORPS PONDS (Deer Lodge County) -----

- see Warm Springs WMA map on page 45

- Open August 15 through September 30.
- Catch-and-release only.
- · Artificial lures only.
- Motorized boats/vessels prohibited.

#### **KEELER CREEK AND TRIBUTARIES ---**

Open third Saturday in May through August 15.

If you don't find the water you are looking for, use

he Standard Daily & Possession Limits on p 24.

#### KOOTENAI RIVER

 As per the District Standard Regulations, the Kootenai River is closed to angling for Bull Trout; any Bull Trout caught must be immediately released.

#### Highway 37 Bridge, near Fisher River, to Idaho Border

- Open entire year.
- Closed to angling June 1 through September 30 within 150-yards upstream and downstream of the Quartz Creek stream mouth unless posted at a greater distance.
- Catch-and-release for Burbot.
- Combined trout: 4 daily and in possession, includes 3 under 13 inches and only 1 over 18 inches.

#### Libby Dam to Highway 37 Bridge, near Fisher River

- Open June 1 through February 28.
- Combined trout: 1 daily and in possession, 28 inch minimum length.
- Brown Trout: All Brown Trout must be killed immediately, kept, and the entire fish turned into FWP. Anglers who catch Brown Trout in the Kootenai River are required to report the catch to FWP within 24 hours (406-752-5501.) Anglers must provide their full name, ALS Number, phone number, date and time of capture, and location on the river. Anglers are required to turn in the whole Brown Trout to a FWP office during regular business hours and within 10 days of capture.

#### Libby Dam to Kootenai Falls

 Brown Trout: All Brown Trout must be killed immediately, kept, and the entire fish turned into FWP. Anglers who catch Brown Trout in the Kootenai River are required to report the catch to FWP within 24 hours (406-752-5501.) Anglers must provide their full name, ALS number, phone number, date and time of capture, and location on the river. Anglers are required to turn in the whole Brown Trout to a FWP office during regular business hours and within 10 days of capture.

#### Kootenai Falls to Idaho Border

Brown Trout: no limit.

#### Kootenai Falls to 0.8 miles downstream of Swinging Bridge

 Snagging: open for Kokanee Salmon from September 15 through November 30.

#### LAKE ALVA -

- Kokanee Salmon: 10 daily and 20 in possession.
- · Northern Pike: no limit.
- · Spearing: open for Northern Pike.

#### LAKE CREEK (near Troy)

- Open to fishing all year, except 150 yards upstream of Keeler Creek to Chase Cutoff Bridge: Closed to angling from July 15 through October 31.
- Brown Trout: no limit.
- Snagging: Downstream of Troy Dam open for Kokanee Salmon from September 15 through November 30.

- Kokanee Salmon: 10 daily and 20 in possession.
- · Northern Pike: no limit.
- Spearing: open for Northern Pike.

# LAKE KOOCANUSA

- Rainbow Trout: Adipose clipped fish less than 22 inches must be released (see location of adipose fin on the Rainbow Trout color plate at the back of this booklet).
- Bull Trout: Catch-and-release only (all Bull Trout must be released immediately). A Lake Koocanusa Bull Trout Catch Card must be in possession when fishing for Bull Trout. See Special Fishing Licenses requirements for application information. It is unlawful to possess a live Bull Trout for any reason.
- Kokanee Salmon: 50 daily and 100 in possession.

# LAKE MARY RONAN

- Kokanee Salmon: 10 daily and 20 in possession.
- Northern Pike: no limit.
- Spearing: open for Northern Pike.
- Northern Pike: All Northern Pike caught must be killed immediately. kept and the entire fish turned in to FWP. Anglers who catch Northern Pike in Lake Mary Ronan are required to report the catch to FWP within 24 hours (406-752-5501). Anglers must provide their full name, ALS number, phone number, date and time of capture. and location on the lake. Anglers are required to turn in the whole Northern Pike to a FWP office within 10 days of capture during regular business hours. Edible portions of the fish may be returned to the angler upon request.

# LANDERS FORK (tributary to Blackfoot River) ------

- · Catch-and-release for Cutthroat Trout.
- Combined trout: 3 daily and in possession, only 1 Rainbow Trout over 14 inches, any size Brown Trout.

#### LIBBY POND -----

 Catch-and-release for trout, except anglers 14 years of age or younger who may take 1 trout daily and in possession.

# LION CREEK (tributary to Swan River) -----

· Closed entire year.

#### **Mouth of Lion Creek**

• Closed to angling June 1 through September 30 within a 300-vard radius of the stream mouth, unless posted at a greater distance.

#### LITTLE BITTERROOT LAKE aka Bitterroot Lake ----

• Kokanee Salmon: 20 daily and 40 in possession, no more than 2 daily and 4 in possession over 12 inches.

#### LITTLE BLACKFOOT RIVER AND TRIBUTARIES -

#### **Mainstem River**

- · Catch-and-release for Cutthroat Trout.
- Extended Whitefish season and catch-and-release for trout open December 1 to third Saturday in May with artificial lures and/or maggots only.

#### **Tributaries**

Catch-and-release for Cutthroat Trout.

# LODGEPOLE CREEK AND TRIBUTARIES (Middle Fork Flathead River drainage) -----

· Closed entire year.

Waterbody/Section	Exceptions to Standard Regulatio	ns
-------------------	----------------------------------	----

# LONG CREEK AND TRIBUTARIES (Middle Fork Flathead River drainage) -

· Closed entire year.

# LOON LAKE (near Ferndale) -----

• Combined trout: 4 less than 12 inches and only 1 over 22 inches daily and in possession.

# LOST LAKE (Eureka) -

- Open April 1 through November 30.
- Combined trout: 1 daily and in possession, 22-inch minimum.
- Artificial lures only.

# LOWER STILLWATER LAKE

- Yellow Perch: no limit, only 10 daily over 10 inches. No possession limit.
- Spearing: open for Northern Pike through the ice only.

#### LOWER THOMPSON LAKE

- · Salmon: 10 daily and 20 in possession.
- Spearing: open for Northern Pike through the ice only.
- Walleye: All Walleye caught must be killed immediately, kept and the entire fish turned in to FWP. Anglers who catch Walleye in Lower Thompson Lake, Middle Thompson Lake, and Upper Thompson Lake are required to report the catch to FWP within 24 hours (406-752-5501). Anglers must provide their full name, ALS Number, phone number, date and time of capture, and location on lake. Anglers are required to turn in the whole Walleye to a FWP office within 10 days of capture during regular business hours.

# MARSHALL CREEK (tributary to West Fork Clearwater River) -----

Artificial lures only.

#### McCORMICK POND aka Silver's Lagoon (Missoula)

- Open to fishing for anglers 14 years of age or younger.
- Open April 1 through October 30.
- Combined trout, including Cutthroat Trout: 1 fish daily and in possession.

# MEDICINE LAKE AND TRIBUTARIES (near Philipsburg) ------

#### Lake

Open July 1 through April 30.

#### **Tributaries to lake**

Open July 1 through November 30.

# MIDDLE FORK FLATHEAD RIVER -

# Mainstem and tributaries including headwaters to confluence with North Fork Flathead River (near Blankenship Bridge)

 Single-pointed hooks only. No treble or double hooks. Anglers may remove treble or double hooks from the lure and replace them with a single hook, or the shanks may be cut off the other hook points to leave a single hook. Lures with multiple hook attachments may still be used but any treble hook must be replaced by a single hook.

#### Non-wilderness portion

NOTE: Montana/Glacier National Park boundary is the ordinary high water mark on the park side of the river.

- Closed to angling June 1 through September 30 within a 150-yard radius of the Bear Creek stream mouth.
- Catch-and-release for Cutthroat Trout.
- Rainbow Trout: 5 daily and in possession.
- Extended season open December 1 to third Saturday in May with artificial lures and/or maggots only.
- 38 | If you see this icon, turn to page 17 for information on Sport Fish Consumption Guidelines.

# the Standard Daily & Possession Limits on p If you don't find the water you are looking for, use

#### MIDDLE THOMPSON LAKE -

- Salmon: 10 daily and 20 in possession.
- Spearing: open for Northern Pike through the ice only.
- Walleve: All Walleve caught must be killed immediately, kept and the entire fish turned in to FWP. Anglers who catch Walleye in Lower Thompson Lake, Middle Thompson Lake, and Upper Thompson Lake are required to report the catch to FWP within 24 hours (406-752-5501). Anglers must provide their full name, ALS Number, phone number, date and time of capture, and location on lake. Anglers are required to turn in the whole Walleve to a FWP office within 10 days of capture during regular business hours.

#### MILL CREEK (tributary to Clark Fork River) ----

# **Downstream from the Stewart Street Bridge in Opportunity**

- Catch-and-release only.
- Artificial lures only.

## MONTURE CREEK (tributary to Blackfoot River)

- Catch-and-release for Cutthroat Trout.
- Combined trout: 3 daily and in possession, only 1 Rainbow Trout over 14 inches, any size Brown Trout.
- Artificial lures only, including within 100-yard radius of the mouth.

# MORRELL CREEK AND TRIBUTARIES (tributary to Clearwater River)

# **Entire drainage**

Artificial lures only.

# Mainstem from Cottonwood Lakes Road (USFS Rd 477) bridge upstream to Pyramid Pass Road (USFS Rd 4381) bridge

· Closed entire year.

# MORRISON CREEK AND TRIBUTARIES (Middle Fork Flathead River drainage)

Closed entire year.

#### **NEVADA CREEK (tributary to Blackfoot River) --**

- Catch-and-release for Cutthroat Trout.
- Combined trout: 3 daily and in possession, only 1 Rainbow Trout over 14 inches, any size Brown Trout.

# NINEPIPES POND

• Catch-and-release for trout, except anglers 14 years of age or younger may take 5 trout daily and in possession, only 1 over 14 inches. A Flathead Indian Tribal Permit is required to fish on Ninepipes Pond.

#### NORTH FORK BLACKFOOT RIVER (tributary to Blackfoot River) -

#### **Downstream from the North Fork Falls**

Artificial lures only, including within a 100-yard radius of the mouth.

#### From North Fork Falls downstream to Highway 200 bridge

- Artificial lures only.
- Single point barbless hook lures only.

# **Entire river**

- · Catch-and-release for Cutthroat Trout.
- Combined trout: 3 daily and in possession, only 1 Rainbow Trout over 14 inches, any size Brown Trout.

		_	
Waterbo	odv/Sectio	n E	xcepti

# cceptions to Standard Regulations

# NORTH FORK FLATHEAD RIVER

# Mainstem and tributaries including headwaters to confluence with Middle Fork Flathead River (near Blankenship Bridge)

NOTE: Montana/Glacier National Park boundary is the middle of the river.

- Single-pointed hooks only. No treble or double hooks. Anglers may remove treble or double hooks from the lure and replace them with a single hook, or the shanks may be cut off the other hook points to leave a single hook. Lures with multiple hook attachments may still be used but any treble hook must be replaced by a single hook.
- Closed to angling June 1 through September 30 within a 150-yard radius of the Big Creek stream mouth unless posted at a greater distance.
- · Catch-and-release for Cutthroat Trout.
- Rainbow Trout: 5 daily and in possession.
- Extended season open December 1 to third Saturday in May with artificial lures and/or maggots only.

# NORTH FORK FLINT CREEK (tributary to Georgetown Lake) ------

- Open July 1 through November 30.
- Catch-and-release for Brook Trout.
- Combined trout: 5 daily and in possession.

# NOXON RAPIDS RESERVOIR

• (See Clark Fork River Mouth of Thompson River to Idaho Border)

# PETTY CREEK (tributary to Clark Fork River)

Birdland Bay Bridge to Noxon Rapids Dam

- Combined trout: 3 daily and in possession, only 1 Rainbow Trout over 14 inches, any size Brown Trout.
- Artificial lures only within 100-yard radius of the mouth.

#### **PINE GROVE POND**

Catch-and-release for trout, except anglers 14 years of age or younger

# PLACID CREEK (tributary to Placid Lake) ------

• Kokanee Salmon: 5 daily and 10 in possession.

may take 1 trout daily and in possession.

- Spearing: open for Northern Pike.
- Snagging: open for Kokanee Salmon October 15 through December 31;
   20 daily and 40 in possession.

# PLACID LAKE -

- · Catch-and-release for bass.
- Kokanee Salmon: 10 daily and 20 in possession.
- Snagging: open for Kokanee Salmon October 15 through December 31;
   20 daily and 40 in possession.

# **QUARTZ CREEK AND TRIBUTARIES**

(Kootenai River drainage including West Fork) -

Open third Saturday in May through August 15.

#### RACETRACK POND

- Catch-and-release for trout, except anglers 14 years of age or younger may take 3 combined trout, including Cutthroat Trout, daily and in possession.
- Artificial lures only, except anglers 14 years of age or younger may use bait.

# RATTLESNAKE CREEK AND TRIBUTARIES (near Missoula) ------

#### **Entire river**

- · Catch-and-release for Cutthroat Trout.
- 40 Cycle If you see this icon, turn to page 17 for information on Sport Fish Consumption Guidelines.

# Waterbody/Section

# **Exceptions to Standard Regulations**

- Combined trout: 3 daily and in possession, only 1 Rainbow Trout over 14 inches, any size Brown Trout.
- Artificial lures only, including within 100-yard radius of mouth.

#### Downstream from the mouth of Beeskove Creek

 Closed to fishing from the mouth of Beeskove Creek to 100 yards downstream of Mountain Water Company Dam.

 Catch-and-release for trout, except anglers 14 years of age and younger may take 1 trout daily and in possession.

#### **ROCK CREEK (near Missoula)**

# From the confluence of the East and West forks, near Philipsburg, to the mouth

- Combined trout: 3 Brown Trout daily and in possession, Catch-andrelease for Rainbow Trout and Cutthroat Trout.
- Artificial lures only, except anglers 14 years of age or younger may use bait during the general season.
- Closed to fishing from boats/vessels July 1 through November 30.
- Extended season for Whitefish and catch-and-release for trout open December 1 to third Saturday in May with artificial lures and/or maggots only.

#### SALMON LAKE ---

- Kokanee Salmon: 10 daily and 20 in possession.
- · Northern Pike: no limit.
- · Spearing: open for Northern Pike.

# SEELEY LAKE

- Kokanee Salmon: 10 daily and 20 in possession.
- Bass: no daily or possession limit for entire year.
- · Northern Pike: no limit.
- Spearing: open for Northern Pike.
- Snagging: open for Kokanee Salmon October 15 through December 31; 20 daily and 40 in possession.

#### SHADY LANE POND ---

 Catch-and-release for trout, except anglers 14 years of age or younger may take 1 trout daily and in possession.

#### SILVER LAKE (near Anaconda) ----

• Closed to fishing July 1 through September 30 within a 50 yard radius of the mouth of Storm Lake Creek.

#### SILVERBOW CREEK AND TRIBUTARIES -

#### **Mainstem and Tributaries**

- Artificial lures only in Silver Bow Creek and German Gulch.
- Blacktail Creek is open all year from its mouth near Montana Street in Butte, upstream to Four Mile Road crossing.
- Catch-and-release for Cutthroat Trout

#### SILVER'S LAGOON aka McCormick Pond (Missoula) ----

- Open to fishing for anglers 14 years of age or younger, holders of a "Resident Person with Disability Conservation License" and holders of a "Permit to Hunt from a Vehicle" with the proper prerequisite fishing license. One rod per angler.
- Open April 1 through October 30.
- Combined trout, including Cutthroat Trout: 1 fish daily and in possession.

# Waterbody/Section Exceptions to Standard Regulations

# SKALKAHO CREEK (tributary to Bitterroot River)

• Catch-and-release for Cutthroat Trout, includes Daly Creek.

#### SKYLINE POND (in Butte) -

 Open to fishing for anglers 14 years of age or younger. One rod per child. 1 trout daily and in possession.

#### SMITH LAKE (near Kalispell)-

- Yellow Perch: No limit, only 10 daily over 10 inches. No possession limit.
- Northern Pike: 50 daily and 100 in possession

# **SOUTH FORK FLATHEAD RIVER**

South Fork Flathead River and tributaries, including headwaters to confluence with Flathead River (does not include Hungry Horse Reservoir)

 Single-pointed hooks only. No treble or double hooks. Anglers may remove treble or double hooks from the lure and replace them with a single hook, or the shanks may be cut off the other hook points to leave a single hook. Lures with multiple hook attachments may still be used but any treble hook must be replaced by a single hook.

Mainstem upstream from Hungry Horse Reservoir (from Crossover Boat Ramp south and upstream to the confluence of Youngs and Danaher creeks)

 Bull Trout: catch-and-release from the third Saturday in May through July 31. A Hungry Horse/South Fork Flathead Bull Trout Catch Card must be in possession when fishing for Bull Trout. See Special License requirements for application information. All Bull Trout must be released immediately. It is unlawful to possess a live Bull Trout for any reason.

# Meadow Creek Bridge to Spotted Bear foot bridge and tributaries

- · Catch-and-release for Cutthroat Trout.
- Artificial lures only.

#### Hungry Horse Dam downstream to Devil's Elbow and tributaries

Closed entire year.

#### Devil's Elbow downstream to mouth and tributaries

- Catch-and-release for Cutthroat Trout.
- Rainbow Trout: 5 daily and in possession.
- Extended season open December 1 to third Saturday in May with artificial lures and/or maggots only.

#### SQUEEZER CREEK (tributary to Swan River) --

· Closed entire year.

# ST REGIS COMMUNITY PARK POND -

- Open to fishing for anglers 14 years of age or younger; one rod per child.
- Combined trout, including Cutthroat Trout: 1 fish daily and in possession.

#### ST REGIS RIVER -

- Catch-and-release for Cutthroat Trout.
- Combined trout: 3 daily and in possession, only 1 Rainbow Trout over 14 inches, any size Brown Trout.
- Artificial lures only within 100-yard radius of the mouth.

#### STILLWATER RIVER AND TRIBUTARIES (Flathead River drainage) ----

• Open entire year from mouth of Sunday Creek to lower Stillwater Lake.

# STORM LAKE CREEK (tributary to Silver Lake near Anaconda)

 Closed to fishing July 1 through September 30 from the Silver Lake diversion structure located near the stream mouth down to where the stream enters Silver Lake.

# STUART MILL CREEK (tributary to Georgetown Lake)

- Open July 1 through November 30.
- Catch-and-release for Brook Trout.
- Combined trout: 5 daily and in possession.

# SWAN LAKE

Waterbody/Section

- Bull Trout: Catch-and-release only. All Bull Trout must be released immediately. It is unlawful to possess a live Bull Trout for any reason.
- Walleve: All Walleve caught must be killed immediately, kept, and the entire fish turned in to FWP. Anglers who catch Walleye in Swan Lake and the Swan River are required to report the catch to FWP within 24 hours (406-752-5501). Anglers must provide their full name, ALS Number, phone number, date and time of capture, and location on lake or river. Anglers are required to turn in the whole walleve to a FWP office during regular business hours and within 10 days of capture.

#### SWAN RIVER

- No intentional fishing for Bull Trout.
- Catch-and-release for Cutthroat Trout.
- Closed to angling June 1 through September 30 within a 300-yard radius of the Woodward Creek and Lion Creek stream mouths, unless posted at a greater distance.
- Walleye: All walleye caught must be killed immediately, kept and the entire fish turned in to FWP. Anglers who catch walleye in Swan Lake and the Swan River are required to report the catch to FWP within 24 hours (406-752-5501). Anglers must provide their full name, ALS Number, phone number, date and time of capture, and location on lake or river. Anglers are required to turn in the whole walleve to a FWP office within 10 days of capture during regular business hours.

# Piper Creek Bridge downstream to Swan Lake

Artificial lures only.

### Swan Lake outlet downstream to the Highway 35 Bridge

Open entire year.

#### TALLY LAKE

• Lake Trout: 1 daily and in possession, must be over 42 inches.

#### THOMPSON FALLS RESERVOIR ----

(See Clark Fork River Mouth of Thompson River to Idaho Border)

#### THOMPSON RIVER -----

#### **Entire river**

- Open to fishing entire year.
- Catch-and-release for Cutthroat Trout and Rainbow Trout.
- Brown Trout: 3 daily and in possession, any size.
- Artificial lures only, except anglers 14 years of age or younger may use bait.

#### TOBACCO RIVER --

- Snagging: open for Kokanee Salmon September 15 through November 30.
- Kokanee Salmon: 20 daily and 40 in possession.

the Standard Daily & Possession Limits on p If you don't find the water you are looking for, use

# Waterbody/Section Exceptions to Standard Regulations

# TRAIL CREEK AND TRIBUTARIES (Yakinikak, N. Fork Flathead River drainage)

Closed entire year downstream from mouth of Thoma Creek.

# TROUT CREEK (tributary to Clark Fork River) -----

Artifical lures only within 100-yard radius of the mouth.

#### TROY POND -----

 Catch-and-release for trout, except anglers 14 years of age or younger may take 1 trout daily and in possession.

#### **UPPER STILLWATER LAKE ---**

· Spearing: open for Northern Pike through the ice only.

#### **UPPER THOMPSON LAKE --**

- Kokanee Salmon: 10 daily and 20 in possession.
- Spearing: open for Northern Pike through the ice only.
- Walleye: All Walleye caught must be killed immediately, kept and the entire fish turned in to FWP. Anglers who catch Walleye in Lower Thompson Lake, Middle Thompson Lake, and Upper Thompson Lake are required to report the catch to FWP within 24 hours (406-752-5501). Anglers must provide their full name, ALS Number, phone number, date and time of capture, and location on lake. Anglers are required to turn in the whole Walleye to a FWP office within 10 days of capture during regular business hours.

#### **UPSATA LAKE**

- Catch-and-release for bass.
- · Northern Pike: no limit.
- · Spearing: open for Northern Pike.

# WARM SPRINGS CREEK (near Anaconda)

# **Upstream of Myers Dam**

• Open from the third Saturday in May through November 30.

# Myers Dam to Warm Springs Wildlife Management Area (WMA)

- Open from the third Saturday in May through November 30 except for the section from Myers Dam downstream 50 yards which is closed to fishing July 1 through September 30.
- Extended season: catch-and-release for trout December 1 to third Saturday in May with artificial lures only.

# Warm Springs Wildlife Management Area (WMA)

Open entire year on Warm Springs Wildlife Management Area (WMA).
 See Warm Springs WMA for additional regulations.

#### WARM SPRINGS WILDLIFE MANAGEMENT AREA (WMA) ------

#### All waters

- All ponds and canals open August 15 through September 30 including Job Corps Ponds and Ducks Unlimited Ponds.
- Catch-and-release only. See Kid's Pond and Gravel Pit Pond for exceptions.
- Artificial lures only. See Kid's Pond and Gravel Pit Pond for exceptions.
- Motorized boats/vessels prohibited.

# Job Corps Ponds (Deer Lodge County)

- Open August 15 through September 30.
- Catch-and-release only.
- · Artificial lures only.
- Motorized boats/vessels prohibited.

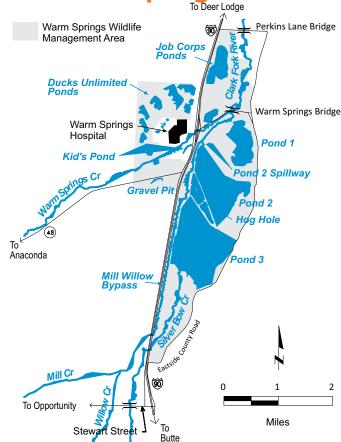
# Kids pond at WSWMA headquarters

- Open entire year.
- 44 CM If you see this icon, turn to page 17 for information on Sport Fish Consumption Guidelines.

# Western District

the Standard Daily & Possession Limits on p 24 If you don't find the water you are looking for, use

# Varm Spri



- Combined trout: 2 daily and in possession.
- Bait may be used.
- Open to fishing by anglers 14 years of age or younger only. One rod per child.

# **Gravel Pit Pond adjacent to Highway 48**

- Open second Friday in June at 5 p.m. through November 30.
- Combined trout: 2 daily and in possession.
- · Bait may be used.

#### **Hog Hole**

Open May 25 through September 30. No trespassing on islands.

#### Pond 3

Open May 25 through November 30 to fishing from non-motorized vessels.

# Mill-Willow Bypass, Warm Springs Creek and Clark Fork River

- Open entire year.
- Closed to fishing from boats/vessels.

# WEST FORK BITTERROOT RIVER DOWNSTREAM OF PAINTED ROCKS DAM

#### **Fishing Regulations**

- Catch-and-release for Cutthroat Trout and Rainbow Trout.
- Brown Trout: 3 daily and in possession.
- Extended season for Northern Pike and Whitefish and catch-andrelease for trout from December 1 to third Saturday in May with aguatic insects, maggots and/or artificial lures only.

# Recreation Rules (see fwp.mt.gov/recreation/permits/floating/ and signs on site for more information)

# West Fork Bitterroot River and upper Bitterroot River (see map page 27)

#### No commercial floating or fishing June 1 to September 15 from:

- Painted Rocks Dam to Applebury Forest Service Site on Fridays.
- Applebury Forest Service Site to Trapper Creek Job Corps site on Saturdavs.
- Trapper Creek Job Corps site on to Hannon Memorial FAS on Sundays.
- Hannon Memorial FAS to Wally Crawford FAS on Mondays.

# No floating of any kind July 1 to September 15 from:

Painted Rocks Dam to Applebury Forest Service Site on Fridays.

# If you don't find the water you are looking for, use the Standard Daily & Possession Limits on p 24. WEST FORK CLEARWATER RIVER AND TRIBUTARIES --

# **Entire drainage**

Artificial lures only.

# West Fork Clearwater River upstream of confluence with Marshall Creek

· Closed entire year.

# WEST FORK THOMPSON RIVER AND TRIBUTARIES -----

- Combined trout: 3 daily and in possession, none over 10 inches.
- Artificial lures only.

# WHALE CREEK AND TRIBUTARIES (North Fork Flathead River drainage)

Closed entire year downstream from Whale Creek Falls.

# WHITEFISH LAKE

• Lake Trout: 20 daily and in possession, only 1 over 36 inches. All fish 30 to 36 inches must be released.

#### WHITEFISH RIVER ---

• Open entire year from Whitefish Lake to State Highway 40 Bridge.

#### WILLOW CREEK (near Warm Springs)

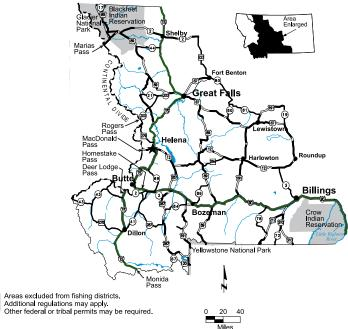
# From Stewart Street Bridge to the Warm Springs WMA

- Catch-and-release only.
- Artificial lures only.

#### WOODWARD CREEK

 Closed to angling within a 150-vard radius of the stream mouth June 1 through September 30, unless posted at a greater distance.

# **Central Fishing District**



The Central Fishing District includes all waters in Montana east of the Continental Divide, (including the Belly and St Mary's River drainages) and west of the following described boundary: Interstate 15 from the Montana-Canada border south to its junction with Hwy 2 at Shelby, then east on Hwy 2 to Chester, then south on Hwy 223 to State Route 80 at Fort Benton, then southeasterly along State Route 80 to its junction with State Route 81, then easterly on State Route 81 to its junction with U.S. Hwy 191, then northeasterly along U.S. Hwy 191 to its junction with State Route 19, then south on State Route 19 to its junction with U.S. Hwy 87 at Grassrange, then south on U.S. Hwy 87 to its junction with U.S. Hwy 12 at Roundup, then west on U.S. Hwy 12 to its junction with State Route 3 at Lavina, then south on State Route 3 to its junction with Interstate 90 at Billings, then easterly and southerly on Interstate 90 to the first crossing of the Little Bighorn River, then southerly along the west bank of the Little Bighorn River to the Montana-Wyoming border.

Note: Roadways that are used as boundaries between the Central and Eastern Fishing Districts are interpreted to be in the Central Fishing District. For additional information regarding the boundaries in this fishing district. please call the following regional headquarters Monday-Friday 8:00 a.m. -5:00 p.m.:

Billings	406-247-2940
Bozeman	
Butte Area Office	406-494-1953
Great Falls	406-454-5840
Helena Area Office	406-495-3260
Lewistown Area Office	406-538-4658
FWP Headquarters	406-444-2449
Hearing Impaired (use Montana Relay)	7-1-1 or 1-800-253-4091

# Central District Standard Regulations

Beaver Ponds: Beaver ponds on streams are governed by the same regulations that govern the streams.

Boat and Motor Restrictions: A complete, updated, copy of Montana Boating Laws can be obtained from any FWP office or FWP license providers. All passengers under the age of 12 must wear a PFD at all times when the boat is in motion if the boat is less than 26 feet long. A wearable, U.S. Coast Guard approved PFD must be available for each occupant of any boat.

**Closed Waters:** Waters operated as fish hatcheries and rearing ponds by FWP and the US Fish and Wildlife Service shall be closed to fishing at all times. Waters in which FWP operates fish traps and other structures are closed to fishing as posted. Certain water-supply lakes, streams and hazardous areas are also closed as posted.

**Dam Closures and Use Restrictions:** In the interest of public health and safety. certain areas above and below most dams are closed to the public. These restrictions include areas where no public access is allowed below the ordinary high-water mark. The restricted areas are identified and delineated by signs and/or boat restraining systems.

The following dams are closed to all boating, sailing, floating, swimming, fishing or other recreational activity as marked by boat restraining systems or as posted to restrict access. Other dams not listed here may also be posted for restricted access. For more information call the FWP Fishing Access Coordinator at 406-444-2449, or contact the Bureau of Reclamation (BOR) 406-247-7298 or DNRC 406-444-2074 or Northwestern Energy (NWE) 888-467-2669.

Black Eagle Dam (NWE, Cascade Co.) Canyon Ferry Dam (BOR, Lewis & Clark Co.) Rainbow Dam (NWE, Cascade Co.) Clark Canyon Dam (BOR, Beaverhead Co.) Cochrane Dam (NWE. Cascade Co.) Hauser Dam (NWE, Lewis & Clark Co.) Hebgen Dam (NWE, Gallatin Co.) Holter Dam (NWE Lewis & Clark Co.) Madison Dam (NWE, Madison Co.)

Morony Dam (NWE, Chouteau Co.) Ruby Dam (DNRC, Madison Co.) Rvan Dam (NWE, Cascade Co.) Tiber Dam (BOR, Liberty Co.) Yellowtail Dam (BOR, Bighorn Co.) Yellowtail Afterbay Dam (BOR, Bighorn Co)

Irrigation Canals and Ditches: Man-made irrigation canals and ditches are open year round unless stated otherwise in exceptions to standard regulations. The same daily and possession limits apply to them as for rivers/streams. Please refer to "Irrigation Canals and Ditches" on page 20 for more details.

**Reservoirs:** Under normal operations, reservoir pool elevation, surface acreage and the mouths of the inlet stream(s) are expected to vary throughout the year. An imaginary line connecting the reservoir shoreline across the mouth of the stream marks the boundary between reservoir and stream/river, and the boundary will move as reservoir levels change. Streams are defined by a sloped streambed that results in a defined current flow between two discernible stream banks. Stream regulations apply upstream from the mouth on the reservoir and often are managed under seasons, limits and special regulations that differ from the reservoir regulations.

Transporting Live Fish: An import permit is required to bring live fish of any kind into Montana. It is unlawful to possess or transport any live fish away from the body of water in which the fish were taken without authorization from FWP with the following exceptions:

- Transportation of fish for authorized commercial purposes (e.g. Baitfish Seining Permit, Commercial Fish Ponds, Commercial Fishing, etc.);
- Use as live bait subject to restrictions imposed by the F&W Commission for the taking, transport and use of live baitfish (see "Bait Regulations" below); or
- 3) It is unlawful to possess or transport live fish, other than authorized baitfish, on roadways that form the boundary between the Eastern and Central fishing districts.

# Methods of Taking Fish

- A valid fishing license is required for all types of fishing.
- Spears and bows are counted as lines for purposes of determining line limits.
- When multiple lines are allowed on a body of water, the maximum number of lines allowed shall not exceed the greater of either the attended lines or the setlines. For example, if an angler wants to spear for Northern Pike on Lake Frances in the winter (where the limit is 2 attended lines all year or 6 setlines through the ice), he/she may have a maximum of only 5 setlines in use if he/she is using one spear, for a total of 6 lines.
- All unattended fishing devices (crayfish traps, minnow traps, fish traps, setlines, etc.) must have the angler's name and phone number or name, date-of-birth and ALS# attached.

#### **Hook and Line Limits**

#### **Open Water**

#### Rivers and Streams

• 1 line with 2 hooks per line, with or without a rod. The rod or line must be attended and in the angler's immediate control.

#### Lakes and Reservoirs

 2 lines with 2 hooks per line. All lines must be attended and in the angler's immediate control.

# Ice Fishing

#### Lakes and Reservoirs

• 2 lines with 2 hooks per line through the ice on lakes, reservoirs, or ponds open to fishing. When a line is used through the ice, the angler need not be in immediate control, but must be in the vicinity and in visual contact with the line.

#### Size of Hole

- In waters not open to spearing, the maximum size hole that may be used for ice fishing is 144 square inches or 12 inches in diameter.
- There is no size limit for a hole used for fishing with a spear.

**Shelters:** It is unlawful to use any ice fishing shelter not conforming to the following rules:

Definition/use: Any hut or enclosure constructed of any material, except ice or snow, for the purpose of ice fishing.

<u>Identification</u>: Identification must be painted on or otherwise affixed to all unattended shelters in legible, 2-inch letters plainly visible at a distance of 100 feet. Identification must include the owner's name and address, name and phone number, or 9/10-digit ALS number. Attended shelters at Clark Canyon Reservoir, Deadman's Basin, Hauser Reservoir, Lake Frances and Lake Helena must also be identified.

Inspection: Each closed shelter shall have a door that an officer may readily open from the outside for inspection when it is occupied.

Waste and Rubbish Disposal: Owners and occupants of shelters are required to keep their shelters (and the area immediately around them) free from rubbish. Anglers must remove waste materials before they leave for the day. <u>Daily Removal</u>: Daily removal of shelters is required on Fitzpatrick Lake, Deadmans Basin and Helena Valley Regulating Reservoir.

<u>Removal After the Season</u>: The owner of an ice fishing shelter shall remove it from the ice before it becomes irretrievable at the end of the season, or within five days from receipt of notification from FWP to remove the shelter.

Bow and Arrow: Waters open to angling are open to taking non-game fish with bow and arrow unless otherwise noted in the exceptions to the standard regulations.

Crossbows: Unlawful.

Nets and Traps: Landing nets may be used for landing hooked fish. See Bait Regulations below for use of nets to harvest bait fish.

#### **Setlines**

• Setlines may be used only on waters specified in District Exceptions.

- Setlines must be checked by the fisherman at least once every 24 hours.
- The angler's name and phone number or name and 9/10-digit ALS# must be attached to each setline.
- Setlines shall not be attached to jugs or other floating devices.

**Snagging:** Snagging of fish is allowed only on waters specified in District Exceptions.

**Spearing:** In all waters open to fishing, non-game fish may be taken with rubber or spring-propelled spears by persons swimming or submerged. Game fish species may be taken with rubber or spring-propelled spears by persons swimming or submerged but only from designated waters.

Spearing may be used through the ice for designated species in designated waters.

# **Bait Regulations**

- Game fish, including Yellow Perch, may not be used as bait (live or dead) except as authorized below under Dead Bait.
- Possession of live non-game fish is prohibited on waters closed to using live fish as bait.
- It is unlawful to release live bait of any kind into Montana waters; do not empty any live bait containers at your fishing site.
- Where live fish may be used as bait (see list below under Live Bait), legal non-game fish may be taken for use as bait in the following manner:
  - with hook and line: or
  - with seines no larger than 12 feet by 4 feet; or
  - with minnow traps (the dimensions shall not exceed 24 inches x 12 inches x 12 inches); or
  - with cast nets (maximum 6-foot radius) and dip nets (no larger than 3 feet x 3 feet).
- Legal non-game fish, except Sculpins (genus *Cottus*) which must be killed prior to transport, may only be transported live to or from:
  - waters where live non-game fish may be used as bait in the Central Fishing District, or
  - anywhere within the boundaries of the Eastern Fishing District.
- On waters within the Central Fishing District that do not allow the use of live bait and are not restricted to artificial flies and lures, Sculpins (genus *Cottus*) may be collected and used as dead bait. Collection screens or nets may not exceed four (4) feet in length on any side. Sculpins must be killed immediately upon collection and may not be used as live bait. [Note: Sculpins (genus *Cottus*) may not be used for bait in the Western Fishing District.]
- See Commercial Fishing License (page 89) requirements for information on commercial harvest permits.
- All unattended fishing devices (crayfish traps, minnow traps, fish traps, setlines, etc.) must have the angler's name and phone number or name and ALS# attached.
- Areas within the Central Fishing District that have been identified as contaminated with Eurasian watermilfoil have additional bait restrictions as described on the next page.

#### **Dead Bait**

- Non-game fish that are freshly killed or have been preserved by freezing, salting or pickling may be used as bait on all waters not restricted to artificial lures only. Heads and entrails of non-game fish may also be used as bait.
- Whole game fish may not be used as bait.

- Parts/pieces of Bass, Burbot (Ling), Channel Catfish, Crappie, Northern Pike, Paddlefish, Sauger, Shovelnose Sturgeon, Tiger Muskie, Walleye, or Yellow Perch may be used as bait if edible portions are not wasted.
- The eggs of Char, Cisco, Arctic Grayling, Salmon or Trout may be used as bait. Parts/pieces of Salmonids may not be used as bait.

#### **Live Bait**

- Live bait fish may not be imported into Montana, except by permit for use in Bighorn Lake and Afterbay Reservoir.
- Bait fish collected in the Bighorn River drainage of Wyoming may be imported under a permit issued by FWP for use only in Bighorn Lake. For a permit, contact the FWP Fisheries Division at 2300 Lake Elmo Drive, Billings, MT 59105 or call (406) 247-2940.
- Live animals such as meal worms, red worms, night crawlers, leeches, maggots, crayfish, reptiles, amphibians and insects may be used as bait on all waters not restricted to artificial lures only.
- Leeches may only be imported into Montana from FWP-approved leech dealers. Anglers who import leeches must have in their possession a billof-sale (a receipt) from the approved out-of-state leech dealer when fishing with leeches in Montana. A list of approved out-of-state leech dealers may be obtained from FWP by calling 406-452-6181.
- Fish species that may be collected and used as live bait in the Central Fishing District include only the following: Fathead Minnow, Flathead Chub, Western Silvery Minnow, Plains Minnow, Emerald Shiner, Longnose Dace, Lake Chub, Creek Chub, Longnose Sucker, and White Sucker. See pages 94-95 for bait fish idenitification. These approved bait species may be used as live fish bait only in the following waters:
  - Bighorn Lake and Afterbay Reservoir
  - Bighorn River—Afterbay Dam to the cable 600 feet downstream, and downstream from the Bighorn FAS
  - Clarks Fork Yellowstone River and tributaries, except the Rock Creek drainage—downstream from the bridge at Bridger
  - Marias River and tributaries downstream from I-15
  - Missouri River downstream from Morony Dam
  - Muddy Creek Drainage near Vaughn, including all streams and drainage canals
  - Teton River and tributaries downstream from I-15
  - Tiber Reservoir (Lake Elwell), Toole and Liberty counties
  - Yellowstone River and all streams and ditches in the drainage downstream from the mouth of the Clarks Fork (except the section of the Bighorn River between the cable 600 feet downstream from Afterbay Dam and the Bighorn FAS).

#### Bait restrictions in Eurasian watermilfoil contaminated areas

Eurasian watermilfoil is an invasive aquatic plant that has become established in some Montana waters. This plant is easily spread from one body of water to another primarily by people transporting plant fragments. Anglers shall inspect all bait buckets, live wells, anchors and gear to ensure that NO PLANT FRAGMENTS are present when leaving a body of water. It takes only a small fragment of Eurasian watermilfoil to start a new plant and infest a body of water.

Areas within the Central Fishing District that have been identified as contaminated with Eurasian watermilfoil are:

- Jefferson River
- Lower Madison River north of I-90
- Missouri River from the confluence of the three forks to the headwaters of Canvon Ferry Reservoir

Toston Reservoir

Additional bait restrictions within the contaminated areas are:

- The collection of bait animals, including commercial seining is not permitted.
- Transport of live aquatic bait animals to and from these contaminated areas is allowed only in clean water (e.g. transport minnows and leeches in well water).

# **General Regulations**

**Possession limit** means the number of fish that you may possess at any time in any form: fresh, stored in freezers or lockers, salted, smoked, dried, canned or otherwise preserved. It is unlawful to preserve fish (salted, smoked, dried, canned, or otherwise preserved) before taking them to your permanent residence (the physical abode or structure you maintain as your principal, legal residence) unless those fish can be counted. Mobile recreational vehicles, travel trailers, tents or storage/freezer lockers do not qualify as permanent residences. No person may sell or take for the purpose of sale any fish except as authorized in commercial fishing regulations.

Daily limit means the number of fish you may legally take during a calendar day. It is unlawful to exceed the standard daily limit unless the regulations for the water body where you are fishing specify a different limit. "Legally taken" means fish caught and not immediately released alive. Where catch-and-release is allowed, fish immediately released alive are considered not taken. A fish when landed and not immediately released becomes part of the daily limit of the person originally hooking the fish, even if the fish is donated to another person. If you receive fish from another angler, those fish also become part of your daily limit. You may possess the daily limit allowed only for the body of water on which you are fishing.

# **Handling and Transporting Legally Taken Fish**

While a person is fishing, or while on the water, or on the ice:

- All fish in possession must be visibly identifiable to species.
- All fish in possession must be whole with head, skin, fins and tail attached. Gills and entrails may be removed (see Disposal of Dead Fish and Fish Entrails on page 16).
- This doesn't prohibit the consumption of fish on the ice or water. However, the fish consumed are part of your daily limit.

Once off the water or ice, fish may be dressed and filleted for transport to your permanent residence, unless size limits apply, under the following conditions:

- All fish can be counted and identified. Two fillets will be counted as one fish. If the catch is frozen prior to transport, each fish or fillet must be packaged so it can be counted.
- Salmonids (Trout, Salmon, Arctic Grayling, Char and Whitefish): the entire skin must be attached to the fillet for identification.

#### **General Fishing Seasons and Hours**

#### **Fishing Hours**

Fishing is allowed at all hours during open fishing seasons unless otherwise specified in District Exceptions to Standard Regulations.

#### Fishing Season: Lakes and Reservoirs

Open entire year unless otherwise specified in District Exceptions to Standard Regulations.

# **Fishing Season: Rivers and Streams**

Open entire year unless otherwise specified in District Exceptions to Standard Regulations.

# **Central District Standard Daily and Possession Limits**

See map on page 47 to make sure you are in the Central District. Each angler may take all of the limits listed in the chart, unless otherwise noted in the Central District Exceptions. For species not listed, there are no limits on the number of fish that may be taken or possessed.

Anglers who move from one fishing water to another may possess the limit of fish allowed only for the water on which they are currently fishing.

Species		Daily and Possession Limits	
T Com inclu Rain Trou U and T	Brook Trout	20 daily and in possession.	
	Combined Trout includes Brown Trout, Rainbow Trout, Golden Trout, Cutthroat Trout and Arctic Grayling	Lakes/Reservoirs: 5 daily and 10 in possession, includes Cutthroat Trout.	
		Rivers/Streams: 5 daily and in possession, only 1 over 18 inches, only 1 can be a Cutthroat Trout. All Arctic Grayling must be released immediately.	
	Lake Trout	3 daily and in possession.	
Bas	ss	5 daily and in possession.	
Bur	bot (Ling)	5 daily and in possession.	
Cha	nnel Catfish	10 daily and in possession.	
Northern Pike		10 daily and in possession.	
Pallid Sturgeon		None - this is an endangered species and all fish must be released immediately. All waters are closed to fishing for Pallid Sturgeon.	
Salmon (Kokanee & Chinook)		10 daily and in possession.	
Sauger/Walleye		5 daily, <b>only 2 may be Sauger.</b> Possession limit is 10, only <b>4 may be Sauger.</b>	
Shovelnose Sturgeon		5 daily and in possession, none over 40 inches.	
Tiger Muskie		1 daily and in possession, must be over 40 inches.	
Whitefish		20 daily and 40 in possession.	

2020 GENERAL FISHING SEASON			
Control	Rivers and Streams	Lakes and Reservoirs	
Central District	Open all year unless otherwise specified in Exceptions to Standard Regulations.	Open all year	
If you don't find the water you are looking for listed in the district			

exceptions, use the standard regulations for the district you are fishing in.

# **Central District Exceptions To Standard Regulations**

Check the following list of waters for the body of water you intend to fish in the Central District. If the body of water is not found in the listing of Exceptions, all of the Central District standard seasons, daily/possession limits, and standard regulations apply. Standard regulations apply for species not listed in the Exceptions.

# Waterbody/Section

# **Exceptions to Standard Regulations**

# ABSAROKA-BEARTOOTH WILDERNESS LAKES -

• Combined trout: 10 daily and in possession.

#### ACKLEY LAKE -

• Tiger Muskie: 2 daily and 4 in possession, must be over 36 inches.

#### ANTELOPE BUTTE LAKE aka Ostle Reservoir (Teton County)

• Open May 15 at 12:00 noon through November 30.

#### ARMSTRONG SPRING CREEK -

- · Catch-and-release only.
- · Artificial lures only.

#### AROD LAKES aka Eyraud Lakes -

- Hook and Line/Setlines: 6 lines with 2 hooks per line through the ice only.
- Spearing: open for Northern Pike and nongame fish through the ice only.

#### AXOLOTL LAKES -

• Catch-and-release for Arctic Grayling.

#### BADGER CREEK DRAINAGE (near Heart Butte)

# Downstream from confluence of North Badger and South Badger creeks within National Forest

• Combined trout: 3 daily and in possession, none over 12 inches.

#### BEAVER CREEK (tributary to Canyon Ferry Reservoir)

#### Mouth to US Highway 12

Open June 15 through September 30.

#### BEAVER CREEK (tributary to Missouri River below Hauser Dam)

• Open June 15 through September 30.

#### BEAVERHEAD RIVER

#### **Entire river**

 Combined trout: 5 daily and in possession, only 1 over 18 inches and only 1 may be a Rainbow Trout.

#### Clark Canyon Dam to Pipe Organ Bridge

Open third Saturday in May through November 30.

#### **High Bridge FAS to Henneberry FAS**

 Closed to float fishing by nonresidents and float outfitting on each Saturday from the third Saturday in May through Labor Day.

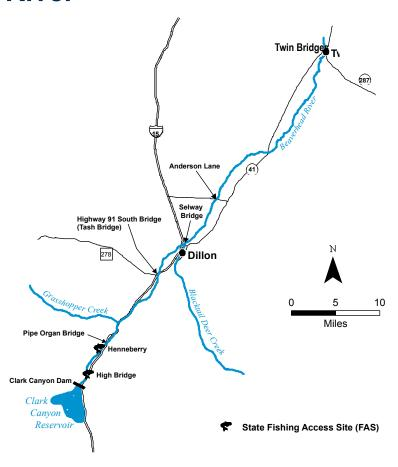
#### **Henneberry FAS to Pipe Organ Bridge**

 Closed to float fishing by nonresidents and float outfitting on each Sunday from the third Sunday in May through Labor Day.

# Highway 91 South Bridge (Tash Bridge) to Selway Bridge

• Closed to float outfitting from the third Saturday in May through Labor Day.

# **Beaverhead** River





AIS Status: New Zealand mudsnail and Curlyleaf pondweed

# **Exceptions to Standard Regulations**

Combined trout: 5 daily and in possession, no size restriction.

- Waterbody/Section Exceptions to Standard R

  BIG COULEE CREEK (tributary to Highwood Creek, near Great Falls)

   Closed entire year.

  BIG HOLE RIVER

  Fishing Regulations

  Entire River

   Catch-and-release for Arctic Grayling.

  Headwaters to Dickie Bridge

   Combined trout: 5 daily and in possession, no size restrict:

  Dickie Bridge to Melrose Bridge (Salmon Fly FAS)

   Artificial lures only; maggots allowed December 1 to the third Sature

  Melrose Bridge (Salmon Fly FAS) to the mouth

   Catch-and-release for trout December 1 to the third Sature

  Melrose Bridge (Salmon Fly FAS) to the mouth

   Catch-and-release for trout December 1 to the third Sature

  Melrose Bridge (Salmon Fly FAS) to the mouth

   Catch-and-release for trout December 1 to the third Sature

  Melrose Bridge (Salmon Fly FAS) to the mouth Artificial lures only; maggots allowed December 1 to third Saturday in
  - Catch-and-release for trout December 1 to the third Saturday in May.

Catch-and-release for trout December 1 to the third Saturday in May

#### Recreation Rules

#### **Entire River**

 All float users are limited to a total of 2 launches at or near each official access site each day. See Big Hole River map for official access sites

#### **Headwaters to Mudd Creek FAS**

 Closed to float outfitting from the third Saturday in May through Labor Day.

# Mudd Creek FAS to Fishtrap FAS

 Closed to float outfitting on each Tuesday from the third Saturday in May through Labor Day.

#### Fishtrap FAS to East Bank BLM FAS

 Closed to float outfitting on each Thursday from the third Saturday in May through Labor Day.

# East Bank BLM FAS to Jerry Creek FAS

 Closed to float outfitting on each Wednesday from the third Saturday in May through Labor Day.

# **Jerry Creek BLM FAS to Divide FAS**

 Closed to float fishing by nonresidents and float outfitting on each Saturday from the third Saturday in May through Labor Day.

# Divide Bridge to Melrose Bridge (Salmon Fly FAS)

 Closed to float fishing by nonresidents and float outfitting on each Sunday from the third Saturday in May through Labor Day.

#### Melrose Bridge (Salmon Fly FAS) to Glen FAS (bridges)

 Closed to float outfitting on each Monday from the third Saturday in May through Labor Day.

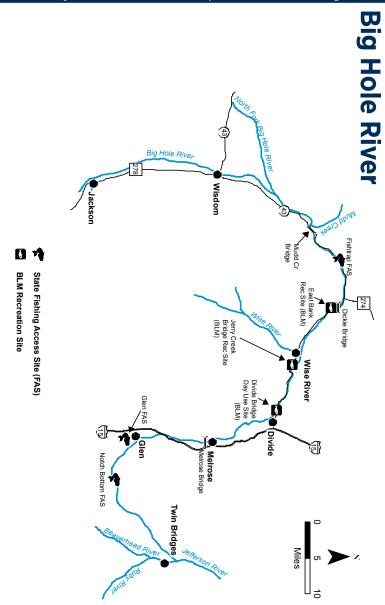
#### Glen FAS (bridge) to Notch Bottom FAS

 Closed to float outfitting on each Friday from the third Saturday in May through Labor Day.

#### BIG SHEEP CREEK (Beaverhead River drainage)

Combined trout: all may be Cutthroat Trout.

If you don't find the water you are looking for, use the Standard Daily & Possession Limits on p 53.



**Central District** 

# Waterbody/Section

# **Exceptions to Standard Regulations**

- Bass: 10 daily and 20 in possession.
- Shovelnose Sturgeon: 2 daily and in possession.
- Sauger/Walleye: 6 daily (only 3 may be Sauger) and 12 in possession (only 3 may be Sauger).
- Channel Catfish: 6 daily and in possession.
- Burbot (ling): 3 daily and in possession.
- Hook and Line: 2 lines with 2 hooks per line on open water and 6 lines with 1 hook per line through the ice.
- Anglers obtaining live bait fish in Montana may use them only in the Montana portion of the lake.

• A State of Montana fishing license is required for all anglers to fish on the Bighorn River within the boundaries of the Crow Reservation, A tribal permit is not required.

# Afterbay Dam to cable 600 feet downstream and downstream from Bighorn FAS

 May use live nongame bait fish (as identified in standard district regulations).

# Cable 600 feet below Afterbay Dam to Bighorn FAS

Artificial lures only.

# BLACKTAIL DEER CREEK (Beaverhead River drainage)

• Combined trout: all may be Cutthroat Trout.

#### BLACKTAIL MEADOWS POND (Dillon) -

 Open to fishing for anglers 14 years of age or younger only. One rod per child.

# BOULDER RIVER (tributary to Jefferson River, near Cardwell)

# Mouth upstream to the bridge on Boulder Cut-Off Road (mile 14.4)

Open January 1 through September 30.

#### BYNUM RESERVOIR COM --

• Hook and Line/Setlines: 6 lines with 2 hooks per line through the ice.

#### **CANYON FERRY RESERVOIR** -

- Catch-and-release for Brown Trout, except anglers 14 years of age or younger may take 1 Brown Trout daily and in possession any size.
- Walleye: 20 daily, only 1 over 20 inches. Possession limit is twice the daily limit.
- Yellow Perch: 10 daily and in possession.
- Northern Pike: no limit
- Spearing: open for Northern Pike through the ice.
- Hook and Line/Setlines: 6 lines with 2 hooks per line through the ice only.

#### **Magpie Bay**

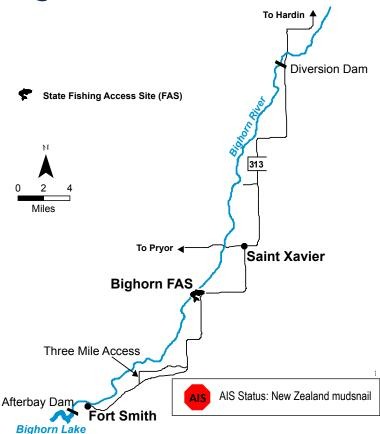
Closed (as posted) March 1 through June 14.

#### CHESSMAN RESERVOIR (Tenmile Creek drainage, near Helena)

Closed to fishing (City of Helena water supply).

If you don't find the water you are looking for, use the Standard Daily & Possession Limits on p 53.

# **Bighorn River**



# Waterbody/Section

# **Exceptions to Standard Regulations**

# 5 CLARK CANYON RESERVOIR

- Burbot (ling): 3 over 23 inches daily and in possession.
   Combined trout: 3 daily and in possession.
   CLARKS FORK YELLOWSTONE RIVER AND TRIBUTARIES --
  Mainstem downstream from the bridge at Bridger
   Hook and Line: 2 lines with 2 hooks per line all year.

  CONFEDERATE GULCH (tributary to Canyon Ferry Reservoir) 
  Mouth to Highway 284
   Open June 15 through September 30. • Burbot (ling): 3 over 23 inches daily and in possession.

Hook and Line: 2 lines with 2 hooks per line all year.

• Open June 15 through September 30.

# COTTONWOOD CREEK (10 miles SW of Martinsdale) -

 Combined trout: limit includes 2 Cutthroat Trout daily and in possession.

#### CULVER POND (Red Rock Lakes National Wildlife Refuge) -

- Closed to angling from November 30 to April 15.
- Artificial lures only.

#### CUT BANK CREEK --

• Open entire year downstream of the Blackfeet Indian Reservation boundary in T33N, R6W, S2.

#### DEADMANS BASIN RESERVOIR --

- Combined trout: 10 daily and in possession.
- Snagging: open for Kokanee Salmon October 1 through December 31, 35 daily and 70 in possession.

#### DEARBORN RIVER

Open third Saturday in May through November 30.

# Upstream from Highway 434 Bridge in T18N R6W, Section 29

Combined trout: 3 daily and in possession, only 1 over 12 inches.

#### DEEP CREEK (tributary to Missouri River, near Townsend)

#### Mouth to North Fork of Deep Creek

• Open June 15 through November 30.

#### DICKENS LAKE (Sun River Wildlife Management Area)

Open May 15 at 12:00 noon through November 30.

# **DIVERSION LAKE (Sun River drainage)**

- · Catch-and-release for Arctic Grayling.
- Combined trout: 5 daily and in possession.

#### DRY CREEK (tributary to Missouri River, near Townsend)

#### Mouth to Flynn Lane

Open June 15 through September 30.

#### DUCK CREEK (tributary to Hebgen Reservoir) -

Open third Saturday in May through November 30.

# **Exceptions to Standard Regulations**

# **EAST FORK HYALITE CREEK -**

# Above Hyalite Reservoir including East Fork Hyalite Creek and West Fork Hvalite Creek

- Open July 15 through November 30.
- Combined trout: all may be Cutthroat Trout.

# **Below Hvalite Reservoir**

• Combined trout: all may be Cutthroat Trout.

#### EAST FORK RESERVOIR (near Lewistown)

- Hook and Line/Setlines: 6 lines with 2 hooks per line through the ice.
- Spearing: open for non-game fish and Northern Pike through the ice and by persons swimming or submerged.

#### **EAST GALLATIN RIVER --**

· Northern Pike: no limit

#### ELK LAKE (Beaverhead County)

- The Narrows Creek spawning channel is closed to angling.
- Catch-and-release for Lake Trout and Arctic Grayling.

# ELK SPRINGS CREEK (Red Rock Lakes National Wildlife Refuge)-

- Closed to angling from May 15 to June 15.
- Artificial lures only.

#### ELKS CLUB POND (Lewistown) -

• Open to fishing for anglers 14 years of age or younger only. One rod per child.

# ENNIS RESERVOIR aka Ennis Lake --

Catch-and-release for Arctic Grayling.

#### EYRAUD LAKES aka Arod Lakes -

- Hook and Line/Setlines: 6 lines with 2 hooks per line through ice only.
- Spearing: open for Northern Pike and non-game fish through the ice only.

#### FAIRGROUNDS POND (Helena) --

Open to fishing for anglers 14 years of age or younger only.

#### GALLATIN RIVER -

#### **Entire river**

· Northern Pike: no limit

# Yellowstone National Park to East Gallatin River

Closed to fishing from boats/vessels.

# GHENY POND (near Twin Bridges) -

• Open to fishing for anglers 14 years of age or younger only. One rod per child.

#### GIANT SPRINGS (near Great Falls) -

• Closed entire year where enclosed by concrete walks and masonry work.

#### GIBSON RESERVOIR -

# Gibson Dam upstream to the point where the North and South forks of the Sun River meet, regardless of reservoir level

 Combined trout: 5 daily and in possession. Catch-and-release for Arctic Grayling.

Waterbody/Section	Exceptions to Standard Regulations
waterbouy/Section	Exceptions to Standard Regulations

# GOOSE LAKE (Madison County) -

Open June 15 through November 30.

# GRAYLING CREEK (tributary to Hebgen Reservoir) -

Open third Saturday in May through November 30.

# HARRISON LAKE AND TRIBUTARIES

# Willow Creek arm, as posted

• Open third Saturday in May through the end of February.

# Tributaries to reservoir - North Willow, South Willow and Norwegian Creeks - from the Highway 287 bridges to reservoir

 Open June 15 through November 30. HAUSER RESERVOIR

# Including Canyon Ferry Dam tailwater and Lake Helena

- Combined trout and Kokanee Salmon: 5 trout and Kokanee Salmon daily and in combination and 10 trout and Kokanee Salmon in possession in any combination.
- Walleye: 20 daily, only 1 over 25 inches. Possession limit is twice the daily limit.
- Yellow Perch: 10 daily and in possession, except from April 1 through June 30, only 1 fish daily and in possession, 14 inch minimum.
- Northern Pike: no limit
- Catch-and-release for Brown Trout, except anglers 14 years of age or younger may take 1 Brown Trout daily and in possession, any size.
- Hook and Line/Setlines: 6 lines with 2 hooks per line through the ice only.

#### HAYMAKER CREEK -

Cutthroat Trout: 2 daily and in possession.

#### HELENA VALLEY REGULATING RESERVOIR

# Including irrigation canal in the area from the discharge outlet to 400 vards downstream

- Manually operated watercraft and watercraft powered by electric motors only.
- During ice cover: No fires, all-terrain vehicles, off highway vehicles, snowmobiles, or any other vehicles allowed on the ice. Powered ice augers are permitted.
- Snagging: open for Kokanee Salmon September 1 through October 31: 35 daily and 70 in possession.

## HELLROARING CREEK (Yellowstone River drainage)

Cutthroat Trout: 3 daily and in possession, only one over 14 inches.

#### **HELLS CANYON CREEK (Jefferson River drainage)**

- Open June 15 through September 30.
- · Catch-and-release for Rainbow Trout.

# HIDDEN LAKE aka Our Lake (Teton County)

Combined trout: 3 daily and in possession.

#### HIDDEN LAKE AND TRIBUTARIES (Madison County) -

Open June 15 through November 30.

Central District

# Up to American Bar Gulch (approximately 4.6 miles downstream from Hauser Dam)

- Catch-and-release for Brown Trout, except anglers 14 years of age or vounger may take 1 Brown Trout daily and in possession, any size.
- Walleye: 5 daily, only 1 over 25 inches. Possession limit is twice the daily limit.
- Combined trout and Kokanee Salmon: 5 Rainbow Trout and Kokanee Salmon daily in any combination and 10 Rainbow Trout and Kokanee Salmon in possession in any combination.
- Yellow Perch: 25 daily and in possession.
- · Northern Pike: no limit
- Hook and Line/Setlines: 6 lines with 2 hooks per line through the ice only.

#### HYALITE CREEK AND TRIBUTARIES

# Above Hyalite Reservoir including East Fork Hyalite Creek and **West Fork Hyalite Creek**

- Open July 15 through November 30.
- Combined trout: all may be Cutthroat Trout.

# **Below Hvalite Reservoir**

Combined trout: all may be Cutthroat Trout.

#### HYALITE RESERVOIR

Catch-and-release for Arctic Grayling.

# INDIAN ROAD POND (Townsend)

 Open to fishing for anglers 14 years of age or younger, holders of a "Resident Person with a Disability Conservation License" and holders of a "Permit to Hunt From a Vehicle" with the proper prerequisite fishing license. One rod per angler.

# JEFFERSON RIVER -

### **Entire river**

- Northern Pike: no limit
- Combined trout: 3 daily and in possession, only 1 over 18 inches and only 1 may be a Rainbow Trout.

# **Hells Canyon Creek and Willow Springs Creek**

 Seasonal spawning closure at tributary mouths: Closed to fishing 100 vards upstream and downstream from the creek mouths from April 1 through April 30 and from September 30 through November 30.

# LAKE ELWELL aka Tiber Reservoir

NOTE:

AIS Status: Quagga/zebra mussel

- All watercraft must be inspected prior to leaving.
- Cisco and Whitefish: all fish must be released immediately or killed and counted as part of your limit. It is unlawful to possess live Cisco or Whitefish for any reason.
- Hook and Line/Setlines: 6 lines with 2 hooks per line through the ice only.
- Spearing: open for non-game fish, Northern Pike, Walleye, and Burbot (Ling) through the ice and by persons swimming or submerged.

# LAKE FRANCES COM -

- Closed entire year around the water supply outlet as posted.
- Hook and Line/Setlines: 6 lines with 2 hooks per line through the ice only.
- Spearing: open for non-game fish, Northern Pike, Walleye, and Burbot (Ling) through the ice. Visit fwp.mt.gov/fish 63

# □ LAKE HELENA CHI -

- Catch-and-release for Brown Trout, except anglers 14 years of age or younger may take 1 Brown Trout daily and in possession, any size.
- Yellow Perch: 10 daily and in possession, except from April 1 through June 30, only 1 fish daily and in possession, 14 inch minimum.
- Walleye: 20 daily, only 1 over 25 inches. Possession limit is twice the daily limit.
- Combined trout and Kokanee Salmon: 5 trout and Kokanee Salmon daily and in combination and 10 trout and Kokanee Salmon in possession in any combination.
- · Northern Pike: no limit
- Hook and Line/Setlines: 6 lines with 2 hooks per line through the ice only.

# LITTLE PRICKLY PEAR CREEK AND TRIBUTARIES (tributary to Missouri River)

# **Mouth to Big Sheep Creek**

Open third Saturday in May through Labor Day.

#### LYMAN CREEK (near Bozeman) ·

# From the City water supply intake to a point 1,000 feet upstream

Closed entire year as posted.

# MADISON RIVER C

# Yellowstone National Park boundary to Hebgen Reservoir

 Catch-and-release for Rainbow Trout, except anglers 14 years of age or younger may take 1 Rainbow Trout daily and in possession, any size.

# **Quake Lake outlet to Lyons Bridge**

- Catch-and-release for trout, except anglers 14 years of age or younger may take 1 trout daily and in possession, any size.
- Artificial lures only.
- Closed to fishing from boats/vessels.

# Lvons Bridge to Varney Bridge

- Catch-and-release for trout, except anglers 14 years of age or younger may take 1 trout daily and in possession, any size.
- Artificial lures only.

# **Varney Bridge to Ennis Bridge**

- Catch-and-release for Rainbow Trout, except anglers 14 years of age or younger may take 1 Rainbow Trout daily and in possession, any size.
- Artificial lures only.

# **Ennis Bridge to Ennis Lake**

- Catch-and-release for Rainbow Trout, except anglers 14 years of age or younger may take 1 Rainbow Trout daily and in possession, any size.
- Artificial lures only.
- Closed to fishing from boats/vessels.

#### Ennis Dam to the mouth

· Northern Pike: no limit.

# Warm Springs Day Use Area to Confluence with Jefferson River

No fishing between 2 p.m. and midnight from July 15 through August 15

# MAGPIE CREEK (tributary to Canyon Ferry Reservoir)

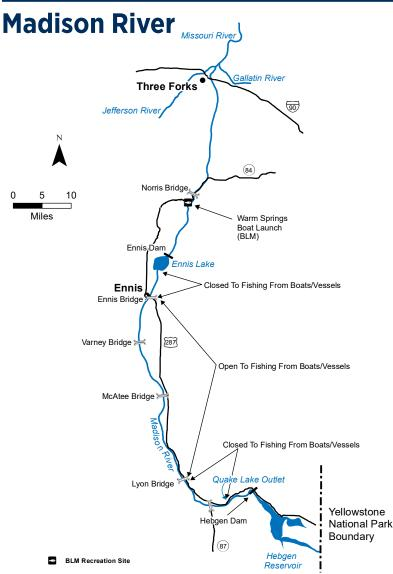
Open June 15 through September 30.

#### MARIAS RIVER -

- Combined trout: 5 daily and in possession, only 1 over 18 inches.
- Mountain Whitefish: 35 daily and in possession.
- Hook and Line/Setlines: 2 lines with up to 2 hooks per line all year.

64 | If you see this icon, turn to page 17 for information on Sport Fish Consumption Guidelines.

Central District



AIS Status: Eurasian watermilfoil and curlyleaf pondweed AIS

Closed entire year from intake of Glacier Park Hotel Company water

# Confluence of Madison and Jefferson Rivers to Holter Dam

# Toston Dam Reservoir (Toston Dam to approximately 1 mile upstream)

Northern Pike: no limit. Spearing through the ice only.

# **Toston Dam to Canyon Ferry Reservoir**

- Localized spawning areas closed as posted from March 1 through June 15.
- Catch-and-release for Brown Trout, except anglers 14 years of age or vounger may take 1 Brown Trout daily and in possession, any size.
- Walleye: 20 daily, only 1 over 20 inches. Possession limit is twice the

# **Canyon Ferry Reservoir**

- Catch-and-release for Brown Trout, except anglers 14 years of age or younger may take 1 Brown Trout daily and in possession, any size.
- Yellow Perch: 10 daily and in possession.
- Walleye: 20 daily, only 1 over 20 inches. Possession limit is twice the daily limit.
- Northern Pike: no limit. Spearing through the ice only.
- Hook and Line/Setlines: 6 lines with 2 hooks per line through the ice only.

# Canvon Ferry Dam to Hauser Dam (includes Hauser Reservoir, Lake **Helena and Canyon Ferry Tailwaters**)

- Catch-and-release for Brown Trout, except anglers 14 years of age or younger may take 1 Brown Trout daily and in possession, any size.
- Combined trout and Kokanee Salmon: 5 trout and Kokanee Salmon daily and in combination and 10 trout and Kokanee Salmon in possession in any combination.
- Yellow Perch: 10 daily and in possession, except from April 1 through June 30, only 1 fish daily and in possession, 14 inch minimum.
- Walleye: 20 daily, only 1 over 25 inches. Possession limit is twice the daily limit.
- Northern Pike: no limit.
- Hook and Line/Setlines: 6 lines with 2 hooks per line through the ice only.

# Hauser Dam to Holter Reservoir (Hauser Dam downstream to American Bar Gulch approximately 4.6 miles)

- Combined trout: Standard river/stream limits apply, except catch-andrelease for Brown Trout.
- Walleye: 5 daily, only 1 over 25 inches. Possession limit is twice the daily limit.
- Northern Pike: no limit.

#### Holter Reservoir (American Bar Gulch downstream to Holter Dam)

- Catch-and-release for Brown Trout, except anglers 14 years of age or younger may take 1 Brown Trout daily and in possession, any size.
- Walleve: 5 daily, only 1 over 25 inches. Possession limit is twice the daily limit.
- Combined trout and Kokanee Salmon: 5 Rainbow Trout and Kokanee Salmon daily in any combination and 10 Rainbow Trout and Kokanee Salmon in possession in any combination.
- Yellow Perch: 25 daily and in possession.
- Northern Pike: no limit.
- Hook and Line/Setlines: 6 lines with 2 hooks per line through the ice only.

# you don't find the water you are looking for, use

**Central District** 

# **Holter Dam to Cascade Bridge**

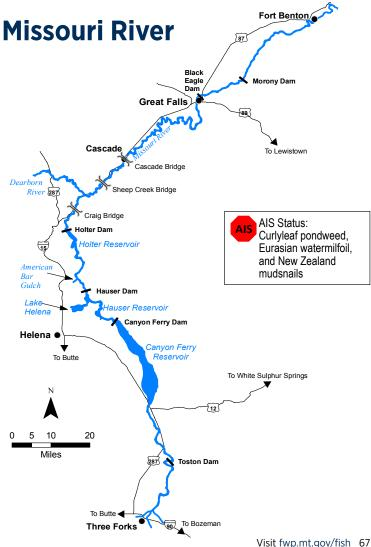
- Combined trout: 3 daily and in possession, only 1 over 18 inches, and only 1 may be a Brown Trout.
- Walleve: 20 daily and 40 in possession.
- · Northern Pike: no limit.

# Cascade Bridge to Black Eagle Dam

- Walleve: 10 daily and 20 in possession.
- · Northern Pike: no limit.

# Morony Dam to Fort Benton

- · Smallmouth Bass: 10 daily and in possession.
- Hook and Line/Setlines: 6 lines with 6 hooks per line all year.



# Waterbody/Section

# **Exceptions to Standard Regulations**

# <sup>□</sup> NELSON SPRING CREEK ---

- Catch-and-release only.
- Artificial lures only.

#### **NEWLAN CREEK RESERVOIR -**

# (Including a 400-yard reach of inlet stream from the mouth up to a concrete water weir, and a 120-vard reach from the dam outlet down to Secondary Highway 259 culvert crossing.)

• Snagging: open for Kokanee Salmon October 1 through October 31; 15 daily and 30 in possession.

#### NORTH FORK SUN RIVER AND TRIBUTARIES -

# Upstream from the point where the North and South forks of the Sun River meet, regardless of reservoir level

• Combined trout: 3 daily and in possession, only 1 over 12 inches, all may be Cutthroat Trout.

#### NORTH FORK TETON RIVER DRAINAGE (near Choteau)

### Within the National Forest

· Catch-and-release for Cutthroat Trout.

# NORTH WILLOW CREEK (near Harrison) -

# **Highway 287 Bridge to Harrison Reservoir**

Open June 15 through November 30.

# NORWEGIAN CREEK (near Harrison) --

# **Highway 287 Bridge to Harrison Reservoir**

Open June 15 through November 30.

#### O'BRIEN CREEK (near Neihart) -

# Above intake to the Neihart public water supply

Closed entire year.

#### ODELL CREEK (Red Rock River drainage)

• Combined trout: all may be Cutthroat Trout.

# OSTLE RESERVOIR aka Antelope Butte Lake (Teton County)

• Open May 15 at 12:00 noon through November 30.

## OTTER LAKE (Madison County) -

- Open June 15 through November 30.
- Combined trout: 1 Rainbow Trout daily and in possession.

# OUR LAKE aka Hidden Lake (Teton County) -

Combined trout: 3 daily and in possession.

#### PARSONS SLOUGH -

#### **Downstream from Loomont Lane**

Open June 15 through September 30.

#### PELICAN POINT POND #1 (largest pond on Pelican Point FAS - near Cascade)

Northern Pike: no limit.

# RATTLESNAKE CREEK AND TRIBUTARIES (near Dillon, Beaverhead County) -

- Closed entire year from city water supply intake to a point 1,000 feet upstream as posted.
- Combined trout: all may be Cutthroat Trout.

#### RED ROCK CREEK (Beaverhead River drainage) -

- Open entire year except May 15 through June 14.
- Cutthroat Trout: no harvest of Cutthroat Trout.
- Artificial lures only.

#### RED ROCK RIVER ---

#### Lima Dam to Clark Canvon Reservoir

- Open third Saturday in May through the end of November.
- Combined trout: 3 daily and in possession, only 1 over 18 inches.

#### **ROCK CREEK AND TRIBUTARIES**

# (tributary to Clarks Fork of the Yellowstone River) -

 West Fork Rock Creek is closed to fishing from the Red Lodge water intake to 1,000 feet upstream.

# ROCK CREEK RESERVOIRS (Robb-Ledford Game Range)

Catch-and-release for Cutthroat Trout.

#### **RUBY RIVER -**

#### **Upstream from Ruby Reservoir**

Combined trout: all may be Cutthroat Trout.

#### **Downstream from Ruby Dam**

 Closed entire year just below Ruby Dam (that portion of the Ruby River from its confluence with the Ruby Dam outlet channel upstream to the dam, including the outlet channel).

# SAGE CREEK (Prvor Mountains) -

Combined trout: all may be Cutthroat Trout.

#### SAWTOOTH LAKE (Beaverhead River drainage) -

Combined trout: 1 Golden Trout daily and in possession.

#### SCOTT RESERVOIR -

Closed to fishing (City of Helena water supply).

# SHEEP CREEK (tributary to Missouri River south of Cascade)

Open third Saturday in May through Labor Day.

# SILVER CREEK aka D2 Ditch (tributary to Prickly Pear Creek)

#### Downstream from the I-15 bridge near Helena

Open third Saturday in May through Labor Day.

#### SLOUGH CREEK (Yellowstone River drainage) --

Cutthroat Trout: 3 daily and in possession, only 1 over 14 inches.

Visit fwp.mt.gov/fish 69

**Central District** 

**Central District** 

#### SMITH RIVER

NOTE: Floating on the Smith River between Camp Baker and Eden Bridge is strictly limited. Mandatory registration, floater's fee and other regulations apply. A drawing for launch dates is held in February with remaining launches filled on a first-come basis. Contact the Great Falls FWP office at 406-454-5840 for more information.

Sheep Creek from bridge upstream of Moose Creek to the mouth, Rock Creek from bridge at Lingshire Road to the mouth, Tenderfoot Creek from falls just upstream of Daisy Creek to the mouth, and Hound Creek from Upper Millegan Road bridge to the mouth.

Open third Saturday in May to November 30.

# **Camp Baker Bridge to Eden Bridge**

- Combined trout: 3 under 13 inches daily and in possession and only 1 over 22 inches daily and in possession.
- Artificial lures only, except anglers 14 years of age or younger may use bait.

#### SODA BUTTE CREEK (Yellowstone River drainage) -

• Cutthroat Trout: 3 daily and in possession, only 1 over 14 inches.

# SOUTH FORK MADISON RIVER (tributary to Hebgen Reservoir)

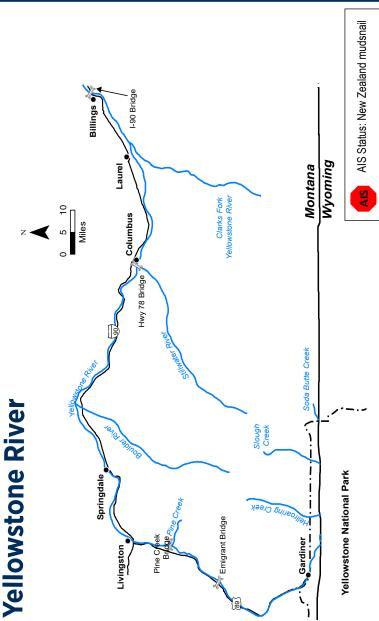
Open third Saturday in May through November 30.

#### SOUTH FORK SUN RIVER AND TRIBUTARIES

Upstream from the point where the North and South forks of the Sun River meet, regardless of reservoir level

• Combined trout: 3 daily and in possession only 1 over 12 inches.

Waterbody/Section	Exceptions to Standard Regulations	the Standard Da
SOUTH FORK TETON RIVER (ne	ear Choteau)	stand
Catch-and-release for C	Cutthroat Trout.	darc
SOUTH FORK TWO MEDICINE R	RIVER DRAINAGE	<u></u>
Within National Forest		<u> </u>
	and in possession, none over 12 inches.	֝֞֞֞֝֞֝֞֝֞֝֞֝֓֞֝֓֞֝֞֝֓֞֝֞֝֓֞֝֓֞֝֞֝֓֓֞֝֞֝֓֞֝֓
SOUTH WILLOW CREEK (near H	Harrison)	SSC Lel
Highway 287 Bridge to Ha	nrrison Reservoir	SSIC Voc
Open June 15 through N	November 30.	드 q
SPLIT ROCK LAKE		<u> </u>
	6 lines with 2 hooks per line through the ice only. thern Pike through the ice only.	Daily & Possession Limits on p 5
SPRING MEADOW LAKE		53.
<ul> <li>No spear fishing or bow</li> </ul>	session, none over 10 inches.	ď
SUNNY SLOPE CANAL		
Downstream from Pishkur		Ð
<ul><li>Catch-and-release for A</li><li>Combined trout: 5 daily</li></ul>		Central
SWAZEE LAKE (Sun River Wildli		$\exists$
<ul> <li>Open May 15 at 12:00 no</li> </ul>	oon through November 30.	<u>m</u>
TIBER RESERVOIR aka Lake Elw	rell   <	
	Quagga/zebra mussel	
<ul> <li>Cisco and Whitefish: all and counted as part of Whitefish for any reaso</li> <li>Hook and Line/Setlines:</li> <li>Spearing: open for non-</li> </ul>	inspected prior to leaving. fish must be released immediately or killed your limit. It is unlawful to possess live Cisco or n. 6 lines with 2 hooks per line through the ice onlygame fish, Northern Pike, Walleye, and Burbot and by persons swimming or submerged.	District
TROUT CREEK (Tributary to Miss	souri River)	
	May through November 30	
TUNNEL LAKE (Teton County) -		
<ul> <li>Combined trout: Include</li> </ul>	es 1 Arctic Grayling.	
TWIN LAKES (Big Hole River dra	ainage)	
<ul><li>Catch-and-release for L</li><li>Combined trout: 3 daily</li></ul>		
VIGILANTE POND (near Virginia		
<ul> <li>Open to fishing for angle per child.</li> </ul>	lers 14 years of age or younger only. One rod	
WADE LAKE (Madison County)		
<ul> <li>Spawning channel and</li> </ul>	channel inlet closed as posted.	
<ul> <li>WARM SPRINGS CREEK (tributa</li> <li>Open June 15 through S</li> </ul>	ary to Missouri River, near Townsend) September 30.	



Waterbody/Section	Exceptions to Standard Regulations	the St
WEST FORK HYALITE CREEK		and:
Above Hyalite Reservoir in West Fork Hyalite Creek	cluding East Fork Hyalite Creek and	the Standard Daily & Possession Limits on p 53.
<ul><li>Open July 15 through No</li><li>Combined trout: all may</li></ul>		ily & P
Below Hyalite Reservoir		SSO
<ul> <li>Combined trout: all may</li> </ul>		essi
WEST FORK MADISON RIVER		- S
Catch-and-release for Ra		Ĭ.
WEST FORK ROCK CREEK		• CS
Red Lodge water intake to	1,000 feet upstream	٥
Closed entire year.		53.
WIDGEON POND (Red Rock Lake	_ ·	_
<ul><li>Closed to angling from N</li><li>Artificial lures only.</li></ul>		
WILLOW CREEK (Meagher Count	ty, near White Sulpur Springs)	ے ا
White Sulphur Springs wat	er intake to its source	12
<ul> <li>Closed entire year.</li> </ul>		=
WILLOW CREEK RESERVOIR (ne		בונומ
• 5 trout daily only 1 over 2		9
	D TRIBUTARIES (near Harrison)	
Willow Creek arm, as poste		١Ę
	lay through the end of February.	Ŀ
Creeks - from the Highway	orth Willow, South Willow and Norwegian	2116
Open June 15 through No.		
WILLOW SPRINGS CREEK (tribut		ح ا
Open June 15 through Se     Catch-and-release for Re	eptember 30.	Ġ
YELLOWSTONE RIVER	allibow frout.	
Entire River		
Smallmouth Bass: 10 dail	ly and in nossession	
	Boundary to Pine Creek Bridge	
Catch-and-release for Cu		
YELLOWSTONE RIVER TRIBUTAR	DIFS	_

### Hellroaring, Slough and Soda Butte creeks upstream from YNP Boundary

• Cutthroat Trout: 3 daily and in possession, only 1 over 14 inches.

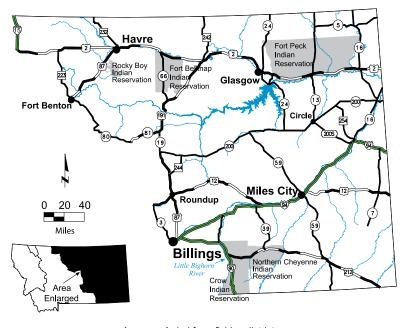
### All tributaries between YNP Boundary and Pine Creek Bridge

Catch-and-release for Cutthroat Trout.

### All tributaries downstream from Springdale

• Combined trout: all may be Cutthroat Trout (unless indicated otherwise in exceptions).

### **Eastern Fishing District**



Areas excluded from fishing districts.
Additional regulations may apply.
Other federal or tribal permits may be required.

The Eastern Fishing District includes all waters lying east of the Central Fishing District. For the boundary description, see Central Fishing District, page 47.

**Note:** Roadways that are used as boundaries between the Central and Eastern Fishing Districts are interpreted to be in the Central Fishing District. See description of the Central and Eastern Fishing District boundary on page 47.

For additional information regarding the boundaries of this district, please call the following regional headquarters Monday-Friday 8:00 a.m. - 5:00 p.m.:

Billings	406-247-2940
Glasgow	
Great Falls	406-454-5840
Havre Area Resource Office	406-265-6177
Lewistown Area Office	406-538-4658
Miles City	406-234-0900
FWP Headquarters	406-444-2449
Hearing Impaired (use Montana Relay)7-1-1	or 1-800-253-4091

### **Eastern District Standard Regulations**

**Closed Waters:** Waters operated as fish hatcheries and rearing ponds by FWP and the US Fish and Wildlife Service shall be closed to fishing at all times. Waters in which FWP operates fish traps and other structures are closed to fishing as posted. Certain water-supply lakes, streams and hazardous areas are also closed as posted.

**Dam Closures and Restrictions:** In the interest of public health and safety, certain areas above and below most dams are closed to the public. These restrictions include areas where no public access is allowed below the ordinary high-water mark. The restricted areas are identified and delineated by signs and/or boat restraining systems.

The following dams are closed to all boating, sailing, floating, swimming, fishing or other recreational activity as marked by boat restraining systems or as posted to restrict access. Other dams not listed here may also be posted for restricted access. For more information call the FWP Fishing Access Coordinator at 406-444-2449, or contact the Bureau of Reclamation (BOR) at 406-247-7296 or the Army Corps of Engineers (ACOE) 406-293-7751.

> Anita Dam (BOR, Yellowstone County) Fort Peck Dam (ACOE, Valley County) Fresno Dam (BOR, Hill County) Tongue River Reservoir (DNRC, Big Horn County)

**Beaver Ponds:** Beaver ponds on streams are governed by the same regulations that govern the streams.

Fort Peck Reservation - Tribal Boundary Water Regulations: Non-tribal members licensed through the State of Montana and/or Fort Peck Tribes that are fishing in waters that form the exterior boundaries of the Reservation -- Big Muddy Creek, Missouri River and/or Milk River -- are permitted to harvest the following limits:

Burbot (Ling) 5 daily and in possession Channel Catfish 10 daily and 20 in possession Northern Pike 10 daily and in possession **Paddlefish** 1 per season and in possession Sauger/Walleye 5 daily and 10 in possession

Pallid Sturgeon O (all waters are closed to fishing for Pallid Sturgeon)

Shovelnose Sturgeon 5 daily and in possession

These harvest limits cannot be exceeded, even if the angler possesses both tribal and state licenses, and fishes on and/or off the reservation on the same day. Non-tribal members licensed through the State of Montana and/or the Fort Peck Tribes, that are fishing in exterior boundary waters — Big Muddy Creek, Missouri River and/or Milk River — are limited to a maximum of 6 lines with 6 hooks per line. Unattended lines are required to be identified with the angler's name and/ or license number. Setlines shall not be attached to jugs or floating devices.

Irrigation Canals and Ditches: Man-made irrigation canals and ditches are open year round unless stated otherwise in exceptions to standard regulations. The same daily and possession limits apply to them as for rivers/streams. Please refer to "Irrigation Canals and Ditches" on page 20 for more details.

**Reservoirs:** Under normal operations, reservoir pool elevation, surface acreage and the mouths of the inlet stream(s) are expected to vary throughout the year. An imaginary line connecting the reservoir shoreline across the mouth of the stream marks the boundary between reservoir and stream/river, and the boundary will move as reservoir levels change. Streams are defined by a sloped streambed that results in a defined current flow between two discernible stream banks. Stream regulations apply upstream from the mouth on the reservoir and often are managed under seasons, limits and special regulations that differ from the reservoir regulations.

### **Eastern District Standard Regulations**

### **Transporting Live Fish**

An import permit is required to bring live fish of any kind into Montana. It is unlawful to possess or transport any live fish away from the body of water in which the fish were taken without authorization from FWP with the following exceptions:

- 1) Transportation of fish for authorized commercial purposes (e.g. Baitfish Seining Permit, Commercial Fish Ponds, Commercial Fishing, etc.).
- 2) Use as live bait subject to restrictions imposed by the F&W Commission for the taking, transport and use of live baitfish (see "Bait Regulations" for Eastern Fishing District) below; or
- 3) Within the boundaries of the Eastern Fishing District. It is unlawful to possess or transport live fish, other than authorized baitfish, on roadways that form the boundary between the Eastern and Central fishing districts.
- 4) Transport of live baitfish to and from areas contaminated with Eurasian watermilfoil (Fort Peck Reservoir, Fort Peck Dredge Cut Ponds, and the Missouri River from Fort Peck Dam to the mouth of the Milk River) is allowed ONLY in clean water (e.g. transport minnows in well water).

**Boat and Motor Restrictions:** A complete, updated, copy of the Montana Boating Laws may be obtained by contacting any FWP office or any FWP license agent. All passengers under the age of 12 must wear a PFD at all times when the boat is in motion if the boat is less than 26 feet long. A wearable, U.S. Coast Guard approved PFD must be available for each occupant of any boat.

### **Methods of Taking Fish**

- A valid fishing license is required for all types of fishing.
- Spears and bows are counted as lines for purposes of determining line limits.
- When multiple lines are allowed on a body of water, the number of lines shall not exceed the combination of attended lines, setlines, or spears.
   For example, while spearing for Northern Pike on Tongue River Reservoir in the winter (where the limit is 6 lines through the ice), an angler may only have 5 setlines in use.
- All unattended fishing devices (crayfish traps, minnow traps, fish traps, setlines, etc.) must have the angler's name and phone number or name and ALS# attached.

### **Hook and Line Limits**

### Open Water

### Rivers and Streams

• 6 lines with 6 hooks per line. The line(s) must be attended and in the angler's immediate control unless they are used as setlines. See regulations for Setlines below.

### **Lakes and Reservoirs**

•2 lines with 2 hooks per line or as noted under Exceptions to Standard Regulations. All lines must be attended and in the angler's immediate control unless they are used as setlines. See regulations for Setlines below.

### Ice Fishing

### Lakes, Reservoirs, Rivers and Streams

• 6 lines with 2 hooks per line through the ice. When a line is used through the ice, the angler need not be in immediate control but must be in the vicinity and in visual contact with the line unless they are used as setlines. See regulations for Setlines.

**Size of Hole:** There is no size limit for a hole used for ice fishing or with a spear.

**Shelters:** It is unlawful to use any ice fishing shelter not conforming to the following rules:

Definition/use: Any hut or enclosure constructed of any material, except ice or snow, for the purpose of ice fishing.

Identification: Identification must be painted on or otherwise affixed to all unattended shelters in legible, 2-inch letters plainly visible at a distance of 100 feet. Identification must include the owner's name and address. name and phone number, or 9/10-digit ALS number. Attended shelters at Bearpaw Lake and Beaver Creek Reservoir must also be identified.

Inspection: Each closed shelter shall have a door that an officer may readily open from the outside for inspection when it is occupied.

Waste and Rubbish Disposal: Owners and occupants of shelters are required to keep their shelters (and the area immediately around them) free from rubbish and trash. Anglers must remove waste materials before they leave for the day.

Removal After the Season: The owner of an ice fishing shelter shall remove it from the ice before it becomes irretrievable at the end of the season. or by March 1. Shelters may remain on the ice after March 1 but must be removed daily if not occupied overnight.

### Setlines

- Number of lines is the same as for Hook and Line Limits. Setlines may be used in all waters unless prohibited in the District Exceptions to Standard Regulations.
- Setlines (unattended lines) must be checked by the owner at least once every 24 hours.
- The angler's name and phone number or name and 9/10-digit ALS# must be attached to each setline.
- Setlines shall not be attached to jugs or other floating devices.

Bow and Arrow: Unless otherwise noted in the exceptions to the standard regulations, all waters open to angling are open to taking non-game fish by bow and arrow. Paddlefish can be harvested by bow and arrow anglers with a valid Paddlefish tag and during an open Paddlefish harvest day (see General and Standard Paddlefish Regulations).

Crossbows: Unlawful.

Nets and Traps: Landing nets may be used for landing hooked fish. See Bait Regulations for use of nets to harvest bait fish.

### **Hoop Nets**

- The use of hoop nets is permitted in certain areas of the Eastern Fishing
- The use of hoop nets is limited to licensed resident anglers.
- A permit is required. Permit applications and rules are available at FWP offices in Billings, Miles City and Glasgow.
- Closed statewide March 1 thru May 15

Snagging allowed for: 1) Chinook Salmon on Fort Peck Reservoir only from October 1 through November 30; 2) Paddlefish by anglers with a valid Paddlefish tag/license during an open Paddlefish season (see General and **Standard Paddlefish Regulations)**; and 3) non-game fish on all open waters in the Eastern District except on the Missouri River downstream from Fort Benton to the North Dakota border, the Yellowstone River downstream from the mouth of the Bighorn River, and Powder River downstream of Highway 10 bridge.

**Spearing:** In all waters open to fishing, non-game fish, Northern Pike, Burbot (Ling), Walleye and Whitefish may be taken with rubber or spring-propelled Visit fwp.mt.gov/fish 77

spears by persons swimming or submerged. Spears or gigs may be used through the ice for non-game fish, Northern Pike, Walleye, Sauger and Burbot (Ling).

### **Bait Regulations**

- Game fish, including Yellow Perch, may <u>not</u> be used as bait except as authorized below under Dead Bait.
- Possession of live bait fish is prohibited on waters closed to using live bait.
- It is unlawful to release live bait of any kind into Montana waters; do not empty any live bait containers at your fishing site.
- Where live fish may be used as bait (see list below under Live Bait), legal non-game fish may be taken for use as bait in the following manner:
  - with hook and line; or
  - with seines no larger than 12 feet by 4 feet; or
  - with minnow traps (the dimensions shall not exceed 24 inches x 12 inches x 12 inches); or
  - with cast nets (maximum 6-foot radius) and dip nets (no larger than 3 feet x 3 feet).
- Legal non-game fish, except Sculpins (genus *Cottus*) which must be killed prior to transport, may only be transported live:
  - to or from waters where live fish may be used as bait in the Central Fishing District, or
  - anywhere within the boundaries of the Eastern Fishing District.

<u>Note</u>: Sculpins (genus *Cottus*) may not be used for bait in the Western District.

- Landowner permission is required to capture live bait from privately owned ponds.
- See Commercial Fishing License (page 89) requirements for information on commercial harvest permits.
- All unattended fishing devices (crayfish traps, minnow traps, fish traps, setlines, etc.) must have the angler's name and phone number or name and ALS# attached.
- Areas within the Eastern Fishing District that have been identified as contaminated with Eurasian watermilfoil have additional bait restrictions as described below.

### **Dead Bait**

- Non-game fish that are freshly killed or have been preserved by freezing, salting or pickling may be used as bait on all waters not restricted to artificial lures only. Heads and entrails of non-game fish may also be used as bait.
- Whole game fish may not be used as bait.
- Parts/pieces of Bass, Burbot (Ling), Channel Catfish, Crappie, Northern Pike, Paddlefish, Sauger, Shovelnose Sturgeon, Tiger Muskie, Walleye, or Yellow Perch may be used as bait if edible portions are not wasted.
- The eggs of Char, Cisco, Arctic Grayling, Salmon or Trout may be used as bait. Parts/pieces of Salmonids may not be used as bait.

### Live Bait

- Live bait fish may not be imported into Montana.
- Live animals such as meal worms, red worms, night crawlers, leeches, maggots, crayfish, reptiles, amphibians and insects may be used as bait on all waters not restricted to artificial lures only.
- Leeches may only be imported into Montana from FWP-approved leech dealers. Anglers who import leeches must have in their possession a bill-of-sale (a receipt) from the approved out-of-state leech dealer when fishing with leeches in Montana. A list of approved out-of-state leech

dealers may be obtained from FWP by calling 406-452-6181.

- Fish species that may be collected and used as live bait in the Eastern Fishing District include only the following: Fathead Minnow, Flathead Chub, Western Silvery Minnow, Plains Minnow, Emerald Shiner, Longnose Dace, Lake Chub, Creek Chub, Longnose Sucker, and White Sucker. See pages 94-95 for live bait fish identification.
- These species may be used as live bait only in the following waters:

### Lakes, Reservoirs, Ponds and Impoundments (listed by County):

Big Horn Co. – Tongue River Reservoir (see exceptions to standard regulations)

Blaine Co. – Cow Creek Reservoir, Dry Fork Reservoir, Anita Reservoir, Reser Reservoir

Carter Co. -Doug Gardner #2 Reservoir, Talcott Pond

Custer Co. - Spotted Eagle Pond, Haughan Pond

Daniels Co. - Whitetail Reservoir

Dawson Co. - Hollecker Pond, Johnson Reservoir, Lindsey Reservoir

Fallon Co. - Baker Lake, South Sandstone Reservoir

Garfield Co. - Fort Peck Reservoir, Whiteside Reservoir

Hill Co. - Beaver Creek Reservoir, Bailey Reservoir

McCone Co. - Flat Lake, Fort Peck Reservoir, Hedstrom Reservoir

Petroleum Co. - Fort Peck Reservoir, Petrolia Reservoir

Prairie Co. - Grants Reservoir, Homestead Reservoir

Phillips Co. – Bison Bone Reservoir, Big McNeil Slough, Cole Ponds, Ester Reservoir, Fort Peck Reservoir, Frenchman Reservoir, Little Warm Reservoir, McChesnev Reservoir, Nelson reservoir, Wildhorse Reservoir

Richland Co. - Buxbaum West Reservoir, Gartside Reservoir, Kuester Reservoir

Roosevelt Co. - Bainville Railroad Ponds

Rosebud Co. - Castle Rock Lake, Lee Pond

Sheridan Co. – Box Elder Reservoir, Engstrom Reservoir, Medicine Lake Nat. Wildlife Refuge, Raymond Reservoir

Valley Co. – Fort Peck Dredge Cut Trout Pond, Fort Peck Reservoir, Grub Reservoir, Gut Shot Reservoir, Shoot Reservoir, Triple Crossing Reservoir, Valley Reservoir, VR2 Reservoir, Wards Res., and all BLM reservoirs in the Willow Creek Drainage Wibaux Co. – Wibaux Pond

**Rivers and Streams:** All streams and rivers in the Eastern Fishing District except:

Milk River and its tributaries upstream from Fresno Dam. Beaver Creek upstream from Beaver Creek Reservoir.

### Bait restrictions in Eurasian watermilfoil contaminated areas

Eurasian watermilfoil is an invasive aquatic plant species that has become established in some Montana waters. This water weed is easily spread from one body of water to another primarily by plant fragments. Areas within the Eastern Fishing District that have been identified as contaminated with Eurasian watermilfoil are:

- Fort Peck Reservoir
- Fort Peck Dredge Cut Ponds
- Missouri River from Fort Peck Dam to the mouth of the Milk River
   The additional bait restrictions within the contaminated areas are:
  - Commercial collection of bait animals is not permitted.
  - Transport of live aquatic bait animals to and from these contaminated areas is allowed only in clean water (e.g. transport minnows and leeches in well water).

Anglers shall inspect all bait buckets and live wells to ensure that <u>NO PLANT FRAGMENTS</u> are present when leaving a body of water. It takes only a small fragment of Eurasian watermilfoil (less than 2 inches) to start a new plant and infest a body of water.

### **General Regulations**

**Possession limit** means the number of fish that you may possess at any time in any form: fresh, stored in freezers or lockers, salted, smoked, dried, canned or otherwise preserved. It is unlawful to preserve fish (salted, smoked, dried, canned, or otherwise preserved) before taking them to your permanent residence (the physical abode or structure you maintain as your principal, legal residence) unless those fish can be counted. Mobile recreational vehicles, travel trailers, tents or storage/freezer lockers do not qualify as permanent residences. No person may sell or take for the purpose of sale any fish except as authorized in commercial fishing regulations.

Daily limit means the number of fish you may legally take during a calendar day. It is unlawful to exceed the standard daily limit unless the regulations for the water body where you are fishing specify a different limit. "Legally taken" means fish caught and not immediately released alive. Where catch-and-release is allowed, fish immediately released alive are considered not taken. A fish when landed and not immediately released becomes part of the daily limit of the person originally hooking the fish, even if the fish is donated to another person. If you receive fish from another angler, those fish also become part of your daily limit. You may possess the daily limit allowed only for the body of water on which you are fishing.

### **Handling and Transporting Legally Taken Fish**

While a person is fishing, or while on the water or on the ice:

- All fish in possession must be visibly identifiable to species.
- All fish in possession must be whole with head, skin, fins and tail attached.
   Gills and entrails may be removed. This doesn't prohibit the consumption of fish on the ice or water. However, the fish consumed are part of your daily limit (see Disposal of Dead Fish and Fish Entrails on page 16).
- This doesn't prohibit the consumption of fish on the ice or water. However, the fish consumed are part of your daily limit.

Once off the water or ice, fish may be dressed and filleted for transport to your permanent residence, unless size limits apply, under the following conditions:

- All fish can be counted and identified. Two fillets will be counted as one
  fish. If the catch is frozen prior to transport, each fish or fillet must be
  packaged so it can be counted.
- Salmonids (Trout, Salmon, Arctic Grayling, Char and Whitefish): the entire skin must be attached to the fillet for identification.

### **General Fishing Seasons and Hours**

### Fishing Hours

 Fishing is allowed at all hours during open fishing seasons unless otherwise specified in District Exceptions to Standard Regulations.

### Fishing Season: Lakes/Reservoirs and Rivers/Streams

 All waters open entire year unless otherwise specified in District Exceptions to Standard Regulations.

### **Paddlefish Season Summary by River and River Section**

River	River Section	Color	Season Dates	Harvest Days	C&R Days
	Ft Peck Dam to Ft Benton	white	May 1 - Jun 15	all	all
Missouri River	Ft Peck Dredge Cuts - no snagging	blue	July 1 - Aug 31	all - bow & arrow harvest only	none
	Ft Peck Dam to ND Line	yellow	May 15 - Jun 30	Tue,Wed,Fri,Sat	none
	Big Horn R to Intake Dam	yellow	May 15 - Jun 30	Tue,Wed,Fri,Sat	none
Yellowstone River	Intake FAS	yellow	May 15 - Jun 30	Tue,Wed,Fri,Sat	Sun, Mon,Thur
	Downstream of Intake FAS to ND Line	yellow	May 15 - Jun 30	Tue,Wed,Fri,Sat	none
FAS = Fishing Access Site C&R = Catch-and-release					release

### General Paddlefish Regulations for ALL Areas

- All Paddlefish anglers must purchase a Paddlefish tag, a conservation license, and the required fishing license (see License Requirements pages 12-13). All licenses must be in the angler's immediate possession while fishing.
- Each angler must cast for, hook and reel in his or her own Paddlefish. It is unlawful for another person to do so. It is unlawful to loan tags or use another angler's tag.
- It is unlawful to snag Paddlefish via boat trolling; casting from an anchored or drifting boat is lawful.
- Any fish other than Paddlefish caught while Paddlefishing must be immediately released alive.
- Bow and arrow: lawful on harvest days in sections of river open to harvest or in a bow fishing only area; unlawful for catch-and-release.
- Hook size is limited to 8/0 and smaller for all Paddlefish snagging.
- Gaffs, no longer than 4.5 feet in length, may be used to land a Paddlefish that will be harvested. Gaffs may not be used to land a Paddlefish that will be released.
- Any angler tag locked shut prior to attachment to a Paddlefish shall be void and is not replaceable. Any altered or modified tag shall be void.
   Voided or lost tags are not replaceable.
- Paddlefish must be tagged immediately upon harvest.

### Tagging a Paddlefish

- Cut a small hole in the base of the dorsal fin.
- Insert the metal loop portion of the plastic self-locking tag through this hole and seal tag.
- The metal loop must penetrate the fish so as to make the plastic selflocking tag non-removable when tag is sealed.
- The plastic self-locking tag must be completely sealed so it cannot be reopened. Any fish not tagged in accordance with these instructions shall be considered to be untagged.



- When a Paddlefish is captured and tagged, the fish must be removed from the river by the end of the day (9:00 PM MST).
- Anglers are required to report the harvest of any Paddlefish within 48 hours of harvest.
- Reporting options include on-site at fisheries check station or roving crews, phone hotline (1-877-FWPWILD or 406-444-0356), or online at myfwp.mt.gov/.
- Anglers reporting a harvested Paddlefish will provide the following information: Angler tag number, jaw tag number (if present), length (eye-tail fork), sex, date of harvest and harvest location. Additional information that may be collected on-site includes weight and age structure (jaw section).
- Anglers not reporting a harvested Paddlefish will not be eligible to purchase a Paddlefish tag the following year.
- It is unlawful to possess an untagged Paddlefish or part of one. If anglers fillet a Paddlefish, they must keep the part of the fish back and dorsal fin (back fin) where the tag is attached and sealed to the fish.
- Angler tag must remain with processed fish until consumed.
- It is unlawful for an individual to sell any portion of a Paddlefish including eggs (processed or unprocessed) as prescribed by the Fish & Wildlife Commission.

### **Standard Paddlefish Regulations**

**Daily and Possession Limits and Tags:** One Paddlefish per season per angler. Anglers may select only one of the following three areas, and may only fish in the area selected:

1) Missouri River upstream from Fort Peck Dam to Fort Benton (White Tag) Upper Missouri Paddlefish Drawing: Paddlefish harvest tags will be available via lottery draw for the Upper Missouri River Paddlefish season (White Tag). Anglers need to apply individually or as a party (up to five people). Applications can be submitted either on-line at fwp.mt.gov, at an FWP office (see page 11 for addresses) or mailed. You may purchase one bonus point per year; either at the time of application or between July 1 and September 30 of the current year. If you do choose to purchase a bonus point at the time of application, you may not purchase one from July - September.

- Applications must be received by FWP no later than 5:00 PM March 27, 2020.
- Unsuccessful applicants can still catch-and-release Paddlefish with their Conservation, Fishing and Paddlefish Licenses.
- Paddlefish Snagging: open May 1 to June 15 from 6:00 AM to 9:00 PM (MST) daily.
- Catch-and-release snagging: open May 1 to June 15 from 6:00 AM to 9:00 PM. Proof of purchase of a white (or Upper Missouri River) Paddlefish license is required for catch-and-release fishing.
- All Paddlefish caught while catch-and-release fishing must be released immediately, may not be gaffed, and must remain at least partially submerged in water at all times (to avoid injury to the fish).

### 2) Fort Peck Dredge Cuts (west of Park Grove Bridge and Nelson Dredge) (Blue Tag)

- Bow and Arrow: open July 1 through August 31 for Paddlefish. One Paddlefish per angler. An unused blue Paddlefish tag is required to fish for Paddlefish.
- Snagging: no snagging allowed, this is an archery only season.

- 3) Yellowstone River from Bighorn River confluence to Intake Dam (not including Intake Fishing Access Site), downstream of Intake Fishing Access Site to North Dakota State Line, Powder River downstream of Highway 10 bridge, and Missouri River downstream of Fort Peck Dam (Yellow Tag)
  - · Fishery is managed under a harvest target so annual harvest will not exceed 1.000 Paddlefish. FWP will announce a 24-hour closure of the harvest season through a public news release. Closure can be immediate at Intake FAS (Intake Dam to ½ mile downstream) to prevent exceeding the estimated harvest target. Other yellow tag areas will close as noted in the 24-hour notice. For current information on harvest status call the Miles City FWP office at 406-234-0900.
  - Following announcement of the harvest closure, catch-and-release snagging will be allowed, at Intake Fishing Access Site only, for 10 consecutive calendar days or through June 30, whichever comes first.
  - The Montana nonprofit corporation designated to accept Paddlefish egg donations in exchange for a free fish cleaning service, in accordance with guidelines developed and implemented through the annual Memorandum of Understanding, is authorized to accept and transport lawfully taken and tagged Paddlefish donated by the angler. Paddlefish harvested on the Yellowstone River between the Burlington Northern Railroad Bridge at Glendive and the North Dakota state line are eligible for donation to the cleaning station at Intake FAS.
  - Paddlefish Harvest Days: open Tuesdays, Wednesdays, Fridays and Saturdays from May 15 through June 30 from 6:00 AM to 9:00 PM (MST) daily, unless closed earlier by FWP.
  - It is unlawful to release a Paddlefish on a harvest day during the Paddlefish season.
  - An unused yellow Paddlefish tag is required to fish for Paddlefish. The tag must be properly placed on the first Paddlefish caught and landed.
  - Paddlefishing closed Sundays, Mondays and Thursdays (see exception under Intake Fishing Access Site below).

### Intake Fishing Access Site (Intake Dam to ½ mile downstream)

- Paddlefish Catch-and-Release Days: open Sundays, Mondays and Thursdays from May 15 through June 30 from 6:00 AM to 9:00 PM (MST) daily, unless closed earlier by FWP.
  - All Paddlefish caught on catch-and-release days must be released immediately, may not be gaffed, and must remain at least partially submerged in water at all times (to avoid injury to the fish).
  - Evidence of purchasing a current year yellow Paddlefish tag must be in possession to catch-and-release snag for Paddlefish.
  - Bow and arrow fishing unlawful on catch-and-release days.
- Paddlefish Harvest Days: open Tuesdays, Wednesdays, Fridays and Saturdays from May 15 through June 30 from 6:00 AM to 9:00 PM (MST) daily, unless closed to harvest earlier by FWP.
  - It is unlawful to release a Paddlefish on a harvest day during the Paddlefish season.
  - An unused yellow Paddlefish tag is required to fish for Paddlefish. The tag must be properly placed on the first Paddlefish caught and landed
  - Closed to fishing, snagging or landing Paddlefish from boats/vessels during the open Paddlefish season (i.e. May 15 through June 30 or earlier as posted on site).

### **Eastern District Standard Daily and Possession Limits**

Each angler may take all of the limits listed in the chart, unless otherwise noted in the Eastern District Exceptions. For species not listed, there are no limits on the number of fish that may be taken or possessed.

Anglers who move from one fishing water to another may possess the limit of fish allowed only for the water on which they are currently fishing.

Species		Daily and Possession Limits		
Ţ	Brook Trout	10 daily and in possession.		
	Combined Trout includes Brown Trout, Rainbow	Lakes/Reservoirs: 5 daily and 10 in possession, includes Cutthroat Trout.		
R	Trout, Golden Trout and Arctic Grayling	Rivers/Streams: 5 daily and in possession.		
U T	Cutthroat Trout	Lakes/Reservoirs: included in the "Combined Trout" daily and possession limit.		
		Rivers/Streams: all Cutthroat Trout must be released immediately.		
2	Lake Trout	3 daily and 6 in possession.		
	Bass	5 daily and in possession.		
	Burbot (Ling)	5 daily and in possession.		
	<b>Channel Catfish</b>	10 daily and 20 in possession.		
Crappie		15 daily and 30 in possession.		
Northern Pike		10 daily and in possession.		
	Paddlefish	1 per season and in possession. Tag required.		
Pallid Sturgeon		None - this is an endangered species and all fish must be released immediately. All waters are closed to fishing for Pallid Sturgeon.		
<b>Salmon</b> (Kokanee & Chinook)		5 daily and 10 in possession.		
Sauger/Walleye		5 daily and 10 in possession.		
Shovelnose Sturgeon		5 daily and in possession, none over 40 inches.		
	Tiger Muskie	1 daily and in possession, must be over 40 inches.		
	Whitefish	20 daily and 40 in possession.		

2020 GENERAL FISHING SEASON				
Eastern District	Rivers and Streams	Lakes and Reservoirs		
	Open all year	Open all year		

If you don't find the water you are looking for listed in the district exceptions, use the standard regulations for the district you are fishing in.

### **Eastern District Exceptions To Standard Regulations**

Check the following list of waters for the body of water you intend to fish in the Eastern District. If the body of water is not found in the listing of Exceptions, all of the Eastern District standard seasons, daily/possession limits, and statewide regulations apply. Standard regulations apply for species not listed in the Exceptions.

### Waterbody/Section

### **Exceptions to Standard Regulations**

### BIGHORN RIVER (east of Billings) -

### **Entire river**

 Sauger/Walleye: 5 daily, only 2 may be a Sauger. Possession limit is 10, only 4 may be Sauger.

### BOXELDER RESERVOIR aka Bolster Dam (Sheridan County) -

Yellow Perch: 25 daily and 50 in possession.

### FORT PECK DREDGE CUTS (west of Park Grove Bridge and Nelson Dredge) -

- Bow and Arrow: open July 1 through August 31 for Paddlefish, 1 per season and in possession. An unused blue Paddlefish tag is required to fish for Paddlefish.
- Combined trout: 2 Trout daily and in possession.
- Hook and Line/Setlines: 2 lines with 2 hooks per line on open water and 6 lines with 6 hooks per line through the ice.
- Snagging: no snagging allowed.

### FORT PECK KIDS POND (near Downstream Campground) -----

• Open to fishing for anglers 14 years of age or younger only. One rod per child.

### FORT PECK RESERVOIR

### Fort Peck Dam to Beauchamp Creek and CMR Trail 837

- Sauger/Walleye: 5 daily, only 2 may be a Sauger. Possession limit is 10, only 4 may be Sauger.
- Spearing: Chinook Salmon and Lake Trout may be taken by spear or gig through the ice December 1 through March 31.
- Snagging: allowed only for Chinook Salmon from October 1 through November 30.

### HOME RUN POND (Glasgow) -

• Open to fishing for anglers 14 years of age or younger only. One rod per child.

### JUDITH RIVER (from Hwy 81 downstream to mouth) --

 Sauger/Walleve: 5 daily, only 2 may be Sauger, Possession limit is 10. only 4 may be Sauger.

### LAKE ELMO ---

Bow fishing prohibited.

### MARIAS RIVER-

- Sauger/Walleve: 5 daily only 2 may be a Sauger. Possession limit is 10. only 4 may be Sauger.
- Combined trout: 5 daily and in possession, only 1 over 18 inches.

### MEDICINE LAKE NATIONAL WILDLIFE REFUGE (Sheridan County)

- Refuge open to fishing year-round.
- Consult refuge specific regulations available at the office, informational kiosks, or online: fws.gov/refuge/Medicine\_Lake/visit/ rules and regulations.html

the Standard Daily & Possession Limits on p

Missouri River Upstream from Fort Peck Dam

### **Entire river**

 Snagging: it is unlawful to snag for fish other than Paddlefish on the Missouri River downstream from Fort Benton; any fish other than Paddlefish must be immediately released alive.

### **Upstream from Fort Peck Dam to Fort Benton**

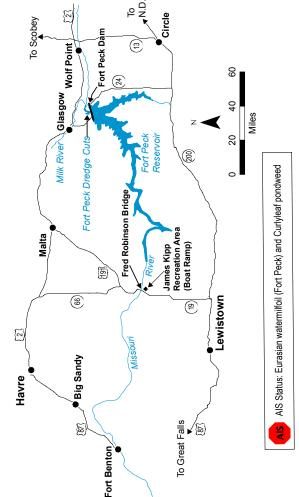
 Sauger/Walleye: 5 daily, only 2 may be a Sauger. Possession limit is 10, only 4 may be Sauger.

### Fort Peck Dam to the mouth of the Milk River

- · Combined trout: 2 trout daily and in possession.
- Hook and Line/Setlines: 2 lines with 2 hooks per line on open water and 6 lines with 6 hooks per line through the ice.

### Downstream from Fort Peck Dam near Duck Island as posted

• Closed from March 1 through July 31 to fishing and wading as posted.



# **Eastern District**

### MUSSELSHELL RIVER -

### Downstream from where North and South forks meet to Confluence with Fort Peck

- Sauger/Walleye: 5 daily, only 2 may be Sauger. Possession limit is 10, only 4 may be Sauger.
- Channel Catfish: 10 daily and in possession

### POWDER RIVER -

### Downstream from Highway 10 Bridge

 Snagging: unlawful to snag for fish other than Paddlefish; any fish other than Paddlefish must be immediately released alive.

### ROSS RESERVOIR (Blaine County) -

Open third Saturday in May through November 30.

### SPOTTED EAGLE POND (Miles City) ---

• 5 fish daily and in possession, any combination of species.

### TONGUE RIVER -

### **Tongue River Reservoir to Wyoming State Border**

- Fish species allowed for use as live bait are: Fathead Minnow, Flathead Chub, Longnose Dace, Lake Chub, Creek Chub, White Sucker, and Longnose Sucker.
- Sauger/Walleye: 5 daily only 1 may be a Sauger and 10 in possession only 2 may be Sauger.

### Twelve Mile Dam Fishing Access Site (T&Y Dam)

Hook and Line/Setlines: 2 lines with 2 hooks per line all year.

### TONGUE RIVER RESERVOIR

- Fish species allowed for use as live bait are: Fathead Minnow, Flathead Chub, Longnose Dace, Lake Chub, Creek Chub, White Sucker, and Longnose Sucker.
- Crappie: 30 daily and 60 in possession.
- Sauger/Walleye: 5 daily only 1 may be a Sauger and 10 in possession only 2 may be Sauger.
- Hook and Line/Setlines: 6 lines with 6 hooks per line through the ice.

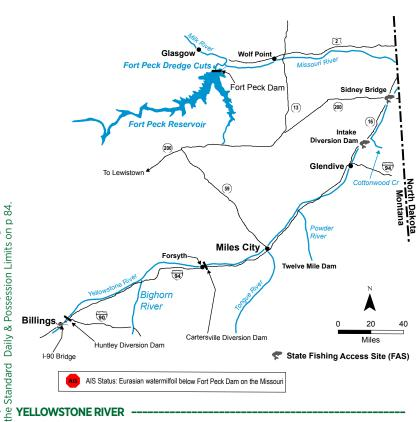
### WARM SPRINGS CREEK (Fergus County) -

• Combined trout: 5 daily and in possession, only 1 over 18 inches.

### WIND CREEK (Blaine County) -

Closed entire year from Clear Creek road crossing to Ross Reservoir Dam.

### Yellowstone & Lower Missouri Rivers



### YELLOWSTONE RIVER

### **Entire River**

Smallmouth Bass: 10 daily and in possession.

### I-90 Bridge at Billings to the mouth of the Bighorn River

- Combined trout: 5 daily and in possession, only 1 over 18 inches, all may be Cutthroat Trout.
- Sauger/Walleye: 5 daily only 2 may be a Sauger and 10 in possession only 4 may be Sauger.

### Mouth of the Bighorn River to Cartersville Diversion Dam at Forsyth

 Sauger/Walleye: 5 daily only 2 may be a Sauger and 10 in possession only 4 may be Sauger.

### Downstream from the mouth of the Bighorn River, not including Intake Fishing Access Site

 Snagging: unlawful to snag for fish other than Paddlefish; any fish other than Paddlefish must be immediately released alive.

### **Intake Fishing Access Site**

Hook and Line/Setlines: 2 lines with 2 hooks per line all year.

### Other Statewide Permit Requirements and Laws

**State School Trust Lands:** Your conservation license provides anglers, hunters and trappers access to legally accessible State School Trust Lands for fishing and hunting. Other recreational activities such as hiking and bird watching still require the \$10 state lands recreational use permit. These activities cannot, by Federal statute, be covered by the conservation license. Additional information regarding the rules, regulations, and restrictions governing these activities is available from FWP or contact DNRC at 406-444-2074.

- On lands outside designated campgrounds there is a 2-day camping limit.
- Motorized travel is only allowed on public roads or on designated roads.
- No open fires are allowed except in designated campground fire pits.
   Contained mechanical heat sources are allowed.

**Aquatic Invertebrates - Crayfish/Mussels:** A valid fishing license is required to harvest crayfish for personal use (see "License/Permit Requirements" for specific license requirements). Crayfish may be taken in traps no larger than 24x12x12 inches. Freshwater mussel harvest or possession is prohibited in the Western and Central Fishing Districts. Mussels may be harvested for personal use in the Eastern Fishing District only. No fishing license is required to harvest mussels.

**Commercial Collection of Aquatic Invertebrates and Mussels:** Persons wishing to collect aquatic invertebrates (such as leeches and aquatic insects) for sale or commercial distribution should contact their regional FWP office for information. In accordance with the Administrative Rules of Montana, Section 12.2.501, it is unlawful to take or possess freshwater mussels or their shells for sale or commercial distribution.

### **Commercial Fishing Licenses**

### **Bait Fish Seining: Commercial Harvest, \$10 Fee**

- Contact regional FWP offices for a Bait Fish Seining License and a list of waters open to commercial seining: \$10 fee per year.
- A bait fish seining license is required:
  - For persons 15 years of age or older to seine for or trap and transport bait fish for commercial purposes in Montana;
  - For any person who seines or traps for or has in his/her possession more than 24 dozen non-game bait fish.
- Non-game bait fish (Fathead Minnow, Flathead Chub, Western Silvery Minnow, Plains Minnow, Emerald Shiner, Longnose Dace, Lake Chub, Creek Chub, Longnose, Sucker, and White Sucker) may be harvested commercially and transported in accordance with Administrative Rules of Montana (ARM) Section 12.7.201-12.7.206. See pages 94-95 for live bait fish identification. Live bait fish or leeches may not be imported into Montana for commercial or other purposes unless authorized by FWP. Bait fish may not be exported without FWP authorization. Call 406-452-6181 or go online at fwp.mt.gov for more information.

### Commercial Whitefish Fishing: A permit is required to sell Whitefish.

- Hook and Line Permits: Whitefish may be taken by hook and line for sale in the following waters--Flathead Lake north of the Flathead Reservation boundary, Flathead River north of Flathead Lake, Fisher River, Kootenai River, and Whitefish Lake.
- **Net/Seine Permits:** Whitefish may be taken from the Kootenai River and tributaries (within one mile of the Kootenai River). Application required; fee is \$200 plus a \$1,000 bond per year.

**Fishing Contests:** A permit from FWP is required for most fishing contests. Contact your local FWP office for information and an application or download an application from the FWP website.

**Hoop Net Fishing Permit:** A permit is required to use hoop nets. Permits are only available in the Eastern Fishing District. Contact FWP offices in Billings, Glasgow or Miles City for information.

**Import Permits for Fish:** A permit is required to import live fish into Montana. Contact the FWP Fish Health Lab in Great Falls at 406-452-6181 or download an application from the FWP website.

Indian Reservations and Tribal Lands: Certain waters on Indian Reservations and Tribal Lands may have special rules and permits. Specific information should be Visit fwp.mt.gov/fish 89

obtained from Reservation headquarters.

- The State of Montana and Confederated Salish & Kootenai Tribes have entered into a cooperative agreement on the Flathead Reservation. A tribal permit is required to fish on waters within the exterior boundary of the Reservation. Call tribal headquarters at 406-675-2700 for information.
- The State of Montana and the Fort Peck Tribes have entered into a cooperative agreement on the Fort Peck Reservation. A tribal permit is required to fish on waters within the exterior boundary of the reservation. Call tribal headquarters at 406-768-5305 for information.
- A State of Montana fishing license is required to fish on the Bighorn River inside the boundaries of the Crow Reservation. A tribal permit is not required.

**National Parks:** Certain waters within National Parks have special rules. Specific information may be obtained from the park headquarters. For Glacier National Park, call 406-888-7800 and for Yellowstone National Park, call 307-344-7381.

**Off-Highway Vehicles (OHVs):** <u>Residents</u> – OHVs (ATV, UTV, Dirtbike) must be registered and display a current Off-Highway decal to be used for off-road recreation on public lands (trails, frozen lakes, reservoirs) and a two year \$20 Resident Trail Pass for use on designated roads and trails. To be used on roads (County, state highways, etc.), an OHV must have a license plate and street-legal modifications. Register your OHV with the County Treasurer. <u>Monresidents</u> – OHVs registered in another state must purchase a nonresident permit to operate (anywhere) in Montana. North Dakota residents are exempt. Permits are good for one calendar year, cost \$35 and can be purchased from local vendors (stateparks.mt.gov, OHV Program) or online at app.mt.gov/als. Contact Montana State Parks OHV Program at 406-444-3750 with questions.

**Private Fish Ponds - License Requirements, \$10 application fee:** A person who owns or lawfully controls a private fish or ornamental pond may obtain a license from FWP to stock the pond with fish. Only lawfully purchased fish may be planted. Contact your local FWP office for more information and an application or download the application from the FWP website. No fishing license is required to fish on licensed, privately stocked fish ponds. Fishing license requirements apply to all other ponds and/or waters on private land.

Koi and goldfish ponds must be registered with FWP. Registration forms are available online at **myfwp.mt.gov/fwpPub/koiPond** or from all FWP offices. There is no fee for registering a pond.

**Unattended Fishing Devices:** Any unattended fishing device (crayfish traps, minnow traps, fish traps, setlines, etc.) must have the angler's name and phone number or ALS# attached to it.

### **Motorboat and Vessel Restrictions**

The use of vessels and motors may be restricted on some waters. A complete, updated, copy of the Montana Boating Laws is available from any FWP office, or by calling 406-444-2535. Additional restrictions may be posted at access points to specific waters. Contact the County Sheriff's office or federal agency where you will be boating to find out if additional restrictions are in effect.

All passengers under the age of 12 must wear a personal floatation device (PFD) at all times when the motorboat or vessel is in motion if the motorboat or vessel is less than 26 feet long. A wearable, U.S. Coast Guard approved PFD must be available for each occupant. Children 12 years of age or younger may not operate a motorboat or a personal watercraft (jet skis, water bikes, etc. that use a motor or engine to power a water jet pump as the primary source of propulsion and that is designed to be operated by a person standing or kneeling on the vessel) powered by a motor rated at more than 10 horsepower unless accompanied by someone 18 years of age or older. Youths 13 and 14 may not operate those vessels without possessing a valid Montana motorboat operator's safety certificate or evidence of completing an approved water safety course, unless accompanied by someone 18 years of age or older. A home-study boating course is available from FWP.

Sailboats 12 feet long and longer, and all motorboats and personal watercraft must be registered and numbered. Non-motorized sailboats less than 12 feet long and manually propelled boats, regardless of length, are exempt from registration and taxation. Also exempt are a vessel's lifeboat, government-owned boats, and properly registered boats from out-of-state or country that will not be in Montana for more than 90 consecutive days.

### No-Wake Zones on Lakes - Western Fishing District Only

All watercraft operating on public lakes and reservoirs of 35 surface acres or less within the Western Fishing District are limited to no-wake speed. The Montana Boating Laws booklet contains a complete list of these lakes. Contact your local FWP office for a copy.

All watercraft operating on public lakes and reservoirs greater than 35 surface acres within the Western Fishing District are limited to no-wake speed from the shoreline to 200 feet from the shoreline. No-wake speed is defined as a speed whereby there is no "white" water in the track or path of the vessel or in waves created next to the vessel.

### **General Boating Restrictions**

- Do not anchor a vessel in a position that obstructs a passageway ordinarily used by others.
- Do not operate a vessel within:
  - 20 feet of a designated swimming area marked by white and orange buoys.
  - 50 feet of a swimmer in the water except for boats towing water skiers.
  - 75 feet of an angler or a waterfowl hunter unless it is unavoidable. If unavoidable, travel at no wake speed or at the minimum speed necessary to maintain upstream progress.
  - 200 feet of a diver's flag.
- Motorboats and vessels 16 feet and longer (except canoes and kayaks) must also have a throwable type IV PFD on board.
- It is unlawful to operate or be in actual physical control of a motorboat while under the influence of alcohol or druas.
- All motorboats and vessels must carry equipment as required by the Montana Boating Laws.

Boaters: This flag means there are scuba divers in the area. Montana law requires that motorboats stay at least 200 feet away from a **DIVER DOWN** flag. Violators may be subject to a fine of \$500 or 6 months imprisonment, or both. MCA 23-2-525.



### Definitions

ANGLING/FISHING: Angling or fishing means to capture or attempt to capture fish, or the act of a person possessing any instrument, article or substance for the purpose of taking fish in any location that a fish might inhabit.

ARTIFICIAL LURE: Any man-made lure (including flies) that imitates natural bait. Artificial lures may have a scent infused or applied. Artificial lures do not include fish eggs, any natural or artificial food such as corn and marshmallows, any products that are derivatives of natural foods, any chemically treated or processed natural bait such as salted minnows, nor any artificial dough, paste or edible baits.

ATTENDED LINE: A line with/without a pole held in hand or under immediate control. When used through the ice, the angler need not be in immediate control but must be in the vicinity and in visual contact with the line.

**CALENDAR DAY:** A 24-hour period from midnight to midnight.

**DAILY LIMIT:** The number of fish that may be legally taken during a calendar day. A fish when landed and not immediately released becomes part of the bag limit of the person originally hooking the fish even if the fish is donated to another person. If you receive fish from another angler, those fish also become part of your daily limit.

**DRAINAGE:** All of the waters comprising a watershed, including tributary rivers, streams, sloughs, ponds and lakes that contribute to the water supply of the watershed.

DRESSED FISH: A fish which has been cleaned by removing the entrails. Dressed fish also may be filleted and/or have their head, gills and scales removed.

**ENDANGERED SPECIES:** Species in imminent danger of extinction throughout their range and listed by state or federal regulation.

**FISHING ACCESS SITE (FAS):** An area adjacent to a stream or lake which has been acquired by FWP to allow anglers access to a water body. Fishing access sites are funded in part by fishing license fees.

**FISHING FROM BOATS/VESSELS:** Fishing while on any boat or vessel. When a water is designated as closed to fishing from boats/vessels, anglers may not fish from a boat or vessel, but may use a boat or vessel to access wade fishing opportunities. An angler must be completely out of the boat or vessel while wade fishing.

**FLOAT FISHING:** Any fishing from a boat or vessel, or wade fishing when fishing access is gained by boat or vessel. When a water is designated as closed to float fishing, an angler may not fish from a boat, and may not wade fish in the river or stream, or from the bank or shoreline of the river or stream, when access is gained by boat or vessel.

**FLOAT OUTFITTING:** The operation of any boat or vessel for the commercial purpose of float fishing by a fishing outfitter or fishing guide.

**GAFF:** A hook attached directly to a pole (metal or wooden shaft) or other device. Use of gaffs is permitted only to help land a fish that was lawfully hooked.

**GAME FISH:** All species of the family Salmonidae (trout, salmon, Arctic Grayling, whitefish, Cisco and chars); all species of the genus Sander (Sauger and Walleye); all species of the genus Esox (Northern Pike and Tiger Muskie); all species of the genus Micropterus (Bass); all species of the genus Polyodon (Paddlefish); all species of the family Acipenseridae (Sturgeon); the genus Lota (Burbot or Ling); the species Perca flavescens (Yellow Perch); all species of the genus Pomoxis (Crappie); and the species Ictalurus punctatus (Channel Catfish).

Bull Trout are defined as any trout with white leading margins on the lower fins and no markings on the dorsal fin. (Note: it is unlawful to intentionally fish for Bull Trout in any waters unless specifically authorized in the Western Fishing District Regulations.)

Cutthroat Trout are defined as any trout with a red or orange stripe under its jaw. See the inside cover for an identification (id) key.

Sauger are defined as any Sander (Sauger/Walleye) with multiple small, distinct black spots on the spiny (first) dorsal fin ray membranes.

**HOOK:** A hook is a single, double, or treble point attached to a single shank. A lure with multiple hooks is still considered a single hook.

**HOOP NET:** A cylindrical or conical net distended by a series of hoops or frames, covered by web netting. The net has one or more internal funnel-shaped throats whose tapered ends are directed inward from the mouth

**LEGALLY TAKEN:** Any fish caught using legal methods and not immediately released alive.

**LENGTH:** Measure the greatest length from the tip of the nose to the tip of the tail. Place the fish on a flat surface and squeeze the lobes of the tail fin together so as to achieve the greatest length. Do not measure over the curve of the body.

**LIVE BAIT:** Live bait are animals such as meal worms, red worms, night crawlers, leeches, maggots, crayfish, reptiles, amphibians and insects, which may be used as live bait on all waters not restricted to artificial flies and lures. Live bait includes fish only as specified in Live Bait sections for the Central and Eastern Fishing Districts. No live fish can be used as live bait in the Western Fishing District. Sculpins may not be used as bait live or dead in the Western Fishing District.

**MAINSTEM:** In a drainage, the mainstem is the primary stream or river into which most tributaries flow.

**MOTORBOAT:** A vessel, including a personal watercraft or pontoon, propelled by any machinery/motor/engine of any description, whether or not the machinery/motor/engine is the principal source of propulsion. The term includes boats temporarily equipped with detachable motors/engines.

**NON-GAME FISH:** Any wild fish not otherwise legally classified by statute or regulation. **NOODLING:** A technique for catching fish by hand. It is unlawful to catch fish by hand in any district.

**PERMANENT RESIDENCE:** The physical abode or structure you maintain as your principal, legal residence. A person may have only one permanent residence.

**POSSESSION LIMIT:** The number of fish that may be possessed at any time in any form: fresh, stored in freezers or lockers, salted, smoked, dried, canned, or preserved.

**RESERVOIR:** A body of water artificially impounded behind a man-made dam that extends upstream to the mouth of its inlet stream(s) or river. Reservoirs do not include waters incidentally impounded on a stream or river by a structure such as a check dam for irrigation, a headgate to divert water for irrigation, or similar structures.

Under normal operations, reservoir pool elevation, surface acreage and the mouths of the inlet stream(s) are expected to vary throughout the year. An imaginary line connecting the reservoir shoreline across the mouth of the stream marks the boundary between reservoir and stream/river, and the boundary will move as reservoir levels change. Streams are defined by a sloped streambed that results in a defined current flow between two discernible stream banks. Stream regulations apply upstream from the mouth on the reservoir and often are managed under seasons, limits and special regulations that differ from the reservoir regulations.

SALMONIDAE: Any species of Trout, Char, Salmon, Arctic Grayling, Cisco, or Whitefish. Wild salmonids possess an adipose fin (small fleshy on the back near the tail); hatchery-reared fish sometimes have had this fin intentionally removed.

**SEINE:** A net, usually suspended between two poles, which is pulled through the water to capture fish for bait. Seines used for this purpose must not exceed 12 feet in length and 4 feet in width.

**SETLINE:** A line or lines with or without a pole set to catch fish without the angler being present or within immediate control. The angler's name, phone number, or 9 or 10 digit ALS # must be attached.

**SNAGGING:** A technique of angling in which a hook or hooks are cast into the water and manipulated to embed the hook or hooks into the body of the fish. You have snagged a fish if: (a) you are fishing in a manner that the fish does not voluntarily take the hook in its mouth, or (b) if you accidentally hook the fish in a part of the body other than the mouth.

SPEAR: Any sharp-pointed instrument, with or without barbs, used to capture and/or kill fish by penetrating the body. Usually a spear consists of a shaft with a sharp head or point. Spears may be hand-propelled or propelled with a spring or rubber band.

**SPECIES OF CONCERN:** Native Montana species with limited habitats and/or limited numbers in the state. Such species are at risk of becoming threatened.

**STREAM MOUTH:** The downstream point defined as a straight line running from the most downstream extremity on one stream bank to the most downstream extremity on the other stream bank or a point defined and marked by FWP (also see Reservoir definition).

THREATENED SPECIES: Species that may become endangered within the foreseeable future without conservation measures.

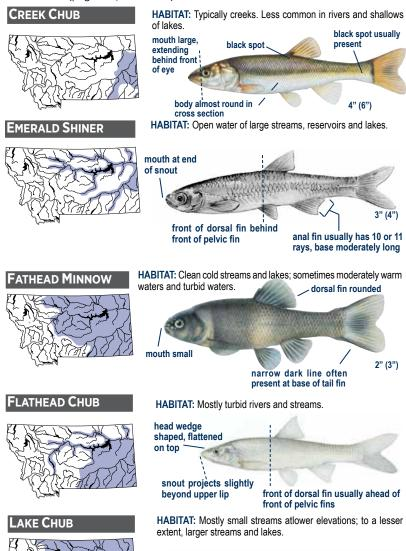
**TRIBUTARY:** Any watercourse that flows into a body of water, including tributaries to a tributary.

**VESSEL:** Every type of watercraft or boat capable of being used as a means of transportation on water except devices that are propelled entirely by kicking fins and the floater sits in the water, such as inner tubes (motor vehicle type), float tubes (belly boats), air mattresses and sailboards when used without mechanical propulsion by an individual. Contact your local warden for more information.

WASTE OF FISH OR GAME: To purposely waste any part of a game fish suitable for food by transporting, hanging, or storing the carcass or flesh in a manner that renders it unfit for human consumption; or, to abandon or dispose of, in the field or water, the carcass or flesh of any game fish suitable for food; or, to use the carcass or flesh of any game fish as bait except as authorized in the bait regulations.

### **Bait Fish Species Identification**

There are 10 species of fish that may be used for bait. The following images are for help in identification (for more details see the "Live Bait Fish Identification" brochure available online or at Regional offices). See the regulations concerning bait use in each District (pages 22, 50 and 78).



body almost round in cross section

barbel

### LONGNOSE DACE



HABITAT: Riffle areas of streams and rivers; to a lesser extent, lakes.



### ONGNOSE SUCKER



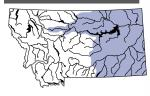
HABITAT: Clean cold streams and lakes; sometimes moderately warm waters and turbid waters scales small, crowded toward front of body:

95-120 in lateral line snout long lower lip much wider than high

### WESTERN SILVERY MINNOW

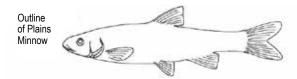
**HABITAT:** Slower portions of medium-sized to larger streams. Sometimes found in creeks and impoundments.

### PLAINS MINNOW



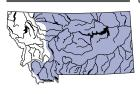
scales large front of dorsal fin ahead 4" (6") of front of pelvic fins

The Western Silvery Minnow and the Plains Minnow are very similar. The Western Silvery Minnow is more streamlined (see



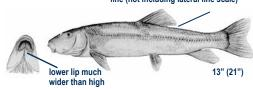
outlines) and has larger scales than the Plains Minnow. Scale counts from lateral line to lateral line under the belly of the fish might be 11 to 17 on the Western Silvery Minnow, and 15 to 22 on the Plains Minnow. Distinguishing these species when live is understood to be very difficult.

### WHITE SUCKER



**HABITAT:** All kinds of lakes and streams but avoids rapid current-very adaptable.

8-10 scales in oblique row above lateral line (not including lateral line scale)



### FISH IDENTIFICATION KEY If you don't know, let it go!

**CUTTHROAT TROUT** are frequently mistaken for Rainbow Trout (see pictures below):

1. Turn the fish over and look under the jaw. Does it have a red or orange stripe? If yes—the fish is a Cutthroat Trout. Carefully release all Cutthroat Trout that cannot be legally harvested (see page 14, releasing fish).

**BULL TROUT** are frequently mistaken for Brook Trout, Lake Trout or Brown Trout (see below):

- 1. Look for white edges on the front of the lower fins. If yes—it may be a Bull Trout.
- 2. Check the shape of the tail. Bull Trout have only a slightly forked tail compared to the lake trout's deeply forked tail.
- 3. Is the dorsal (top) fin a clear olive color with no black spots or dark wavy lines? If yes—the fish is a Bull Trout. Carefully release Bull Trout (see page 14, releasing fish).

### MONTANA LAW REQUIRES:

- All Bull Trout must be released immediately in Montana unless authorized. See Western District regulations.
- Cutthroat Trout must be released immediately in many Montana waters. Check the district standard regulations and exceptions to know where you can harvest Cutthroat Trout.

### **NATIVE FISH**

### Westslope Cutthroat Trout Species of Concern




Average Size: 6"-12"



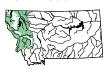
### Yellowstone Cutthroat Trout Species of Concern




Average Size: 6"-12"




### **Bull Trout** A Threatened Species listed under the Endangered Species Act




Average Size: 16"-22"





Average Size: 6"-10"



### Northern Pikeminnow





large, toothless mouth extends behind front of eye (except in small fish)

long snout

Mountain Whitefish



Average Size: 6"-12"

### no spots on back large scales mouth small, no teeth


### **NON-NATIVE FISH**

### **Rainbow Trout**



Note: Native populations of Columbia River Redband Trout exist in localized waters of northwestern Montana.

Average Size: 8"-16"




fewer than 12 anal fin rays

deeply forked tail fin



Note: Native populations of Lake trout exist in a few isolated waters of southwestern Montana.

Average Size: 14"-20"

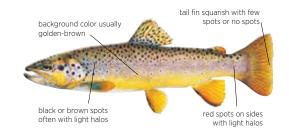


### **NON-NATIVE FISH**

### **Brown Trout**




Average Size: 12"-16"



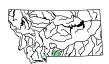
### **Brook Trout**



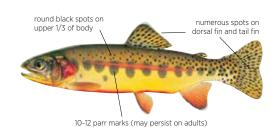
Average Size: 6"-12"



### **Golden Trout**




Average Size: 6"-12"




### Lake Whitefish



Average Size: 19"-27"

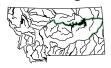




sharklike -

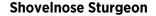
forked tail

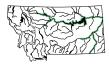
### Pallid Sturgeon An endangered Species listed under the Endangered Species Act





Average Size: 60"








This fish is easily confused with the

Average Size: 20"-32"

### Paddlefish Species of Concern





Average Size: 55"-65"

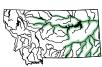
### **Burbot**





Average Size: 16"-24"

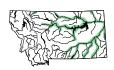
### **Channel Catfish**



Average Size: 14"-20"



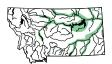
### Sauger Species of Concern



Average Size: 10"-16"



### **NON-NATIVE FISH**



### Walleye

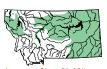


Average Size: 14"-18'

Know the difference between Sauger and Walleye

white spot at base of tail

dorsal fin has



**Yellow Perch** 



Average Size: 6"-10"



**Largemouth Bass** 

upper jaw reaches behind rear margin

of eve in adult

dorsal fin almost completely divided by deep notch

Average Size: 10"-16'

Average Size: 8"-14"

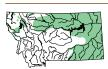
**Smallmouth Bass** 



Average Size: 6"-12"


### **Black Crappie**

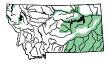
7 or 8 spines side has dark blotches in irregular pattern



Note: Native populations of Northern pike may exist in localized waters of north-central Montana.

Average Size: 18"-26"





Average Size: 7"-10"

### **Black Bullhead**



### Help protect native species

### If you don't know, let it go!

### Key to identification:

**PALLID STURGEON** are frequently mistaken for Shovelnose Sturgeon (see pictures below):

- Look to see if the outer barbels are more than twice the length of the inner barbels. Are the barbels attached closer to the mouth than to the tip of the snout? If yes—the fish is a Pallid Sturgeon. Carefully release all Pallid Sturgeon (see page 14).
- 2. Sturgeon are difficult to distinguish. The Shovelnose Sturgeon is smaller and more common. Montana FWP recommends that all sturgeon be released if you are unsure of the species.

**SAUGER** are frequently mistaken for Walleye (see pictures below):

Look for multiple small, distinct black spots on the spiny dorsal fin (first fin on top). If yes—it
is a Sauger.

### **MONTANA LAW REQUIRES:**

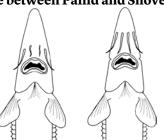
- All Pallid Sturgeon must be released immediately and all sturgeon longer than 40 inches must be released immediately.
- Only two Saugers may be kept on the Missouri River upstream from Fort Peck Reservoir, on Fort Peck Reservoir, and on the Yellowstone River upstream from Forsyth at the Cartersville Diversion Dam.

### Know the difference between Pallid and Shovelnose Sturgeon:

### **Pallid Sturgeon**

Outer barbels 2 times the length of the inner barbels. (Be alert for broken barbels).

Barbels attached close to mouth, about 1/3 the distance between mouth and tip of snout.



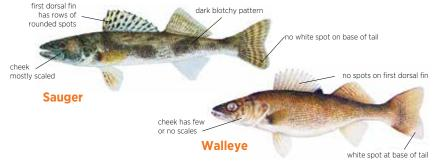
### **Shovelnose Sturgeon**

Outer barbels barely longer than inner barbels.

Barbels attached about 1/2 the distance between mouth and tip of snout.

The Pallid Sturgeon is a fish of concern in Montana and it is listed as an Endangered Species by the U.S. Fish and Wildlife Service. Pallids are a bottom-dwelling fish of the Missouri and Yellowstone Rivers, preferring strong currents flowing over a sandy or gravely river bottom. Learn to distinguish the Pallid from the Shovelnose Sturgeon, a smaller and more common species. Because the sturgeon are hard to identify, Montana FWP recommends that all sturgeon be released if you're unsure of the species.

### Know the difference between sauger and walleye:



### **Montana Fish Records**

Visit fwp.mt.gov/fish/anglingData/records/ for a complete list of Montana fish records – or call 406-444-2449.

If you think you have legally caught a fish in Montana that may be a state record:

- To prevent loss of weight, don't clean or freeze the fish. Keep the fish cool preferably on ice. Take a picture of the fish.
- Get the fish weighed as soon as possible on a certified scale (found in grocery or hardware stores, etc.) and witnessed by an observer. Get an affidavit from the store if no FWP official is present. Measure the length.
- Contact the nearest FWP office to have the fish positively identified and to determine if it is a state record.

Records as of January 1, 2020. Native fish species are shaded.

FISH   Length   Weight   lbs.   SITE   ANGLER   DATE							
FISH				ANGLER			
Arctic Grayling Big Mouth Buffalo	20 40.7	3.63 57.75	Washtub Lake Nelson Reservoir	Glenn Owens Craig D. Grassel	6/28/03		
Black Bullhead	14.37	2.60	Smiley Slough	Birrell White	6/4/94		
			, ,				
Black Crappie	16.7	3.13	Tongue River Reservoir	Al Elser	1973		
Blue Sucker	34.56	13.29	Marias River	Jason Karls	4/19/19		
Bluegill	11	2.64	Peterson's Stock Dam	Brent Fladmo	6/3/83		
Brook Trout		9.06	Lower Two Medicine Lake	John R. Cook	1940		
Brown Trout		29	Wade Lake	E.H. "Peck" Bacon	1966		
Bull Trout (Dolly Varden)	37	25.63	Unknown	James Hyer	1916		
Burbot	39	17.08	Missouri River	Jeff Eugene Iwen	4/18/89		
Channel Catfish	38.75	35.18	Colstrip Surge Pond	John D, Smith	7/7/19		
Chinook Salmon	38	31.13	Fort Peck Reservoir	Carl L. Niles	10/2/91		
Coho Salmon	25.5	4.88	Fort Peck Reservoir (Face of Dam)	Irven F. Stohl	5/29/73		
Cutthroat Trout		16	Red Eagle Lake	Wm. D. Sands	1955		
Golden Trout	23.5	5.43	Cave Lake	Mike Malixi	7/16/00		
Goldeye		3.18	Nelson Reservoir	Don Nevrivy	7/4/00		
Kokanee Salmon	26.8	7.85	Hauser Lake	John Bomar	9/23/03		
Lake Trout	42.5	42.69	Flathead Lake	Ruth Barber	6/23/04		
Lake Whitefish	27	10.46	Flathead Lake	Swan McDonald V	8/26/06		
Largemouth Bass	22.5	8.80	Noxon Rapids Reservoir	Darin Williams	5/2/09		
Mountain Whitefish	23	5.11	Hauser Reservoir	Walt Goodman	10/10/07		
Northern Pike		37.5	Tongue River Reservoir Lance Moyer		1972		
Northern Pikeminnow	27.125	7.88	Noxon Rapids Reservoir	Darrel Torgrimson	5/28/91		
Paddlefish	77	142.5	Missouri River	Larry Branstetter	5/20/73		
Pallid Sturgeon		60	Yellowstone River	Gene Sattler	5/13/79		
Rainbow Trout	38.62	33.1	Kootenai River	Jack G. Housel, Jr.	8/11/97		
Sauger	28.2	8.805	Fort Peck Reservoir	Gene Moore	12/12/94		
Shovelnose Sturgeon	39.75	14.125	Missouri River	Chad Buck	5/21/10		
Smallmouth Bass	21	7.51	Fort Peck Reservoir	Mike Dominick	9/23/17		
Smallmouth Buffalo	38	38	Nelson Reservoir	Brady Miller	4/28/07		
Tiger Muskie	50	38.75	Deadmans Basin Reservoir	Leo Cantin	9/2/12		
Walleye	35	17.75	Tiber Reservoir	Robert Hart	11/18/07		
White Bass	17	2.80	Missouri River	Vernon Pacovsky	10/13/07		
White Crappie	18.5	3.68	Tongue River	Gene Bassett	5/10/96		
White Sturgeon	75	96	Kootenai River	Herb Stout	1968		
Yellow Bullhead	14.0	1.62	Ninepipes Reservoir	Frank Tepp	2/5/15		
Yellow Perch	14.375	2.39	Lower Stillwater Lake	Josh Emmert	2/19/06		
100							





Know the AIS and watercraft inspection regulations. See page 5.

Nonresident boaters must purchase a vessel AIS prevention pass.

### Protect the waters you love to fish!

All watercraft are required to stop at all open watercraft inspection stations.

Before leaving the waterbody be sure to:

Clean: Remove all mud and vegetation from boat, trailer, anchor and gear. Pay attention to crevices and hidden areas. Dispose of debris and unwanted bait in trash.

**Drain:** Remove the drain plug. Drain water from boat and fishing gear including bilge, livewells, internal compartments and bait buckets. Lower motor to ensure all water is drained.

Dry: Dry boat, waders and fishing gear thoroughly; this will kill most invasive species.



For more information visit CleanDrainDryMT.com

### 2020 FWP Kids' Fish Art contest

### **WINNER:**

Briah Ard, age 9





The **brook stickleback** is unique among Montana's fishes in its appearance. This species is native east of the Continental Divide in northeastern Montana. Sticklebacks live in slow streams and lakes with submerged plants. They are spring spawners that build a nest from pieces of vegetation they glue together with a special kidney secretion. Sticklebacks feed on small crustaceans and insects and can reach a length of about 3 inches. They provide some food for other predatory fishes.

## It's

### Take a $\leftarrow$ kid fishing.

It's a rite of passage. A quintessential Montana experience. For both kids and adults, fishing creates memories that will last a lifetime.

### **Free Fishing**June 20-21, 2020

On Father's Day weekend anyone can fish without a fishing license. All other restrictions in these Fishing Regulations still apply. See page 12 for more details

### LET'S GO CATCH SOME FISH!

A basic guide to take kids fishing (for adults who don't have a clue)



fwp.mt.gov/mtoutdoors/pdf/ 2009/KidsFishing.pdf

### **Family Fishing Waters**

Montana has 64 Family Fishing Waters managed exclusively for youth or family fishing. Check the **FishMT** tab on the FWP website for all Family Fishing Waters.

fwp.mt.gov/fish

230,000 copies of this public document were published at a cost of \$0.21 per copy, for an estimated total cost of \$51,870.81, which includes \$48,760.00 for printing and an estimated \$3,110.81 for distribution.